## List of Maps (from Table of Contents)

30.Lea Marston_Green Belt Infill Boundary_ Site Proposals 2021	2
31. Middleton_Green Belt Infill Boundary_2021	3
32. Strategic Gap 2021	4
33. Kingsbury Water Park_Site Proposals 2021	5
34. Atherstone Town Centre Boundary 2021	6
35. Polesworth Town Centre Boundary 2021	7
36. Coleshill town centre boundary 2021	8
37. Neighbourhood Centres Landscape 2021	9
38. Safeguarded Station Site Arley 2021	10
39. Safeguarded station Site Kingsbury 2021	11
40. & 41. Policy LP24 Additional Station parking areas of search	12
1 - Atherstone Station-Additional Parking Areas of Search	12
2 - Coleshill Station - Additional Parking - Areas of Search	13
42.Safeguarded_Route_Former_Baxterley_to_Birch_Coppice_Site Proposals 2021	14
43. Safeguarded Route - Former Hampton in Arden to Whitacre Rail Route 2021	15
44. HS2 Phase 1 and 2b 2021	16



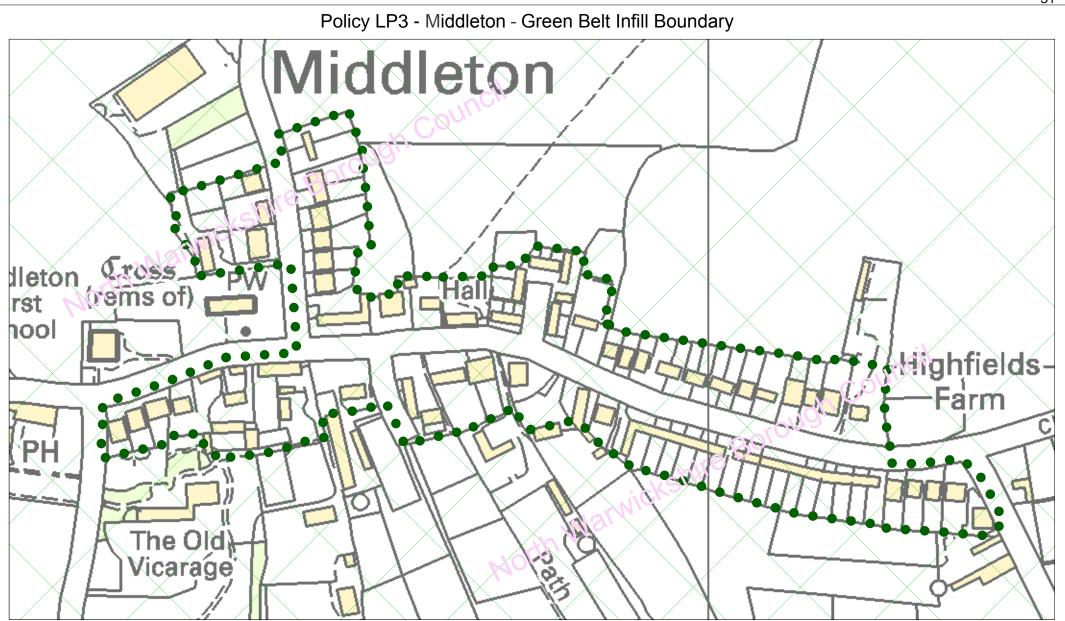
North Warwickshire Local Plan Adopted September 2021 Lea Marston - Green Belt Infill Boundary Boundary

> North Warwickshire Borough Council

Green Belt shown hatched. Green Belt Infill boundary shown dotted green



(C) Crown copyright and database rights 2021 Ordnance Survey 100017910

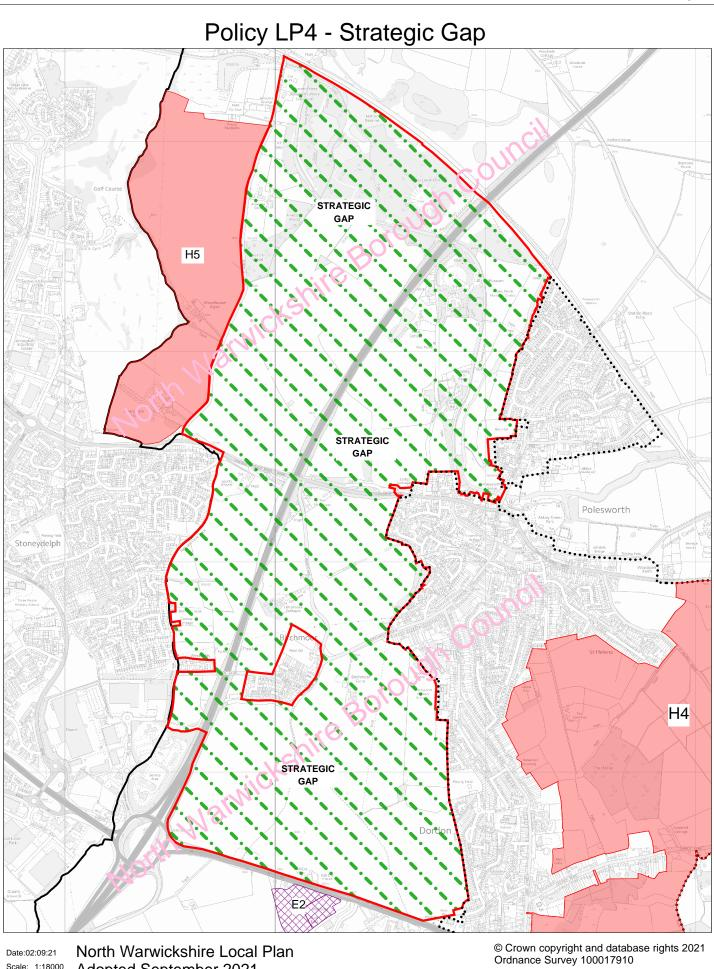


North Warwickshire Local Plan Adopted September 2021 Middleton - Green Belt Infill Boundary

North Warwickshire Borough Council (C) Crown copyright and database rights 2021 Ordnance Survey 100017910



Green Belt shown hatched. Green Belt Infill boundary shown dotted green.

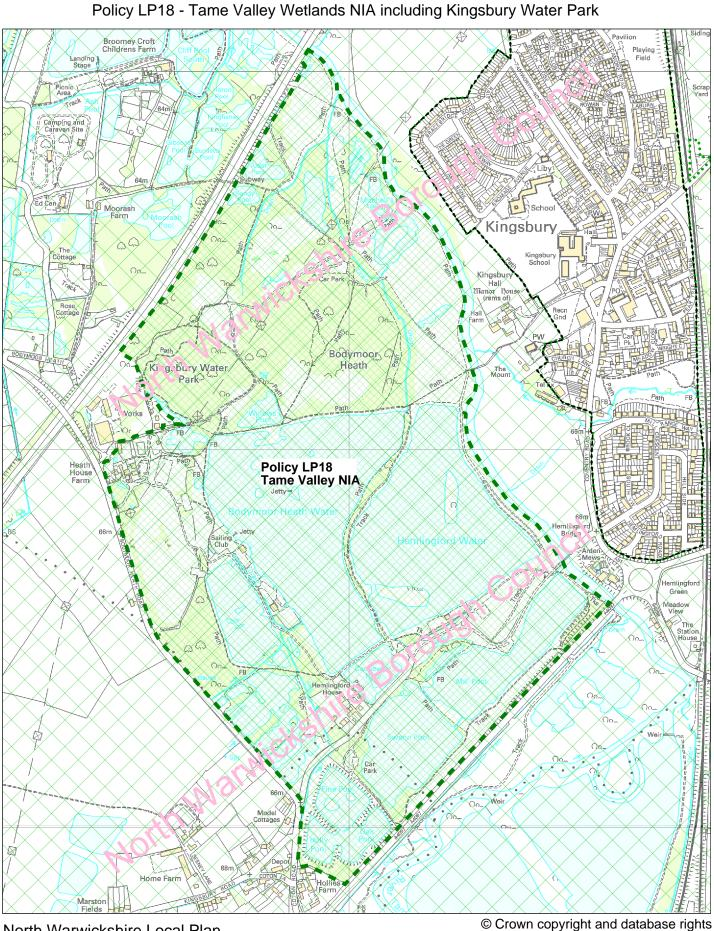


Date:02:09:21 North Warwickshire Local Plan Scale: 1:18000 Adopted September 2021 Strategic Gap

> North Warwickshire Borough Council

Strategic Gap - shown green dash-dot





## North Warwickshire Local Plan Adopted September 2021 Tame Valley Wetlands NIA including Kingsbury Water Park

N B

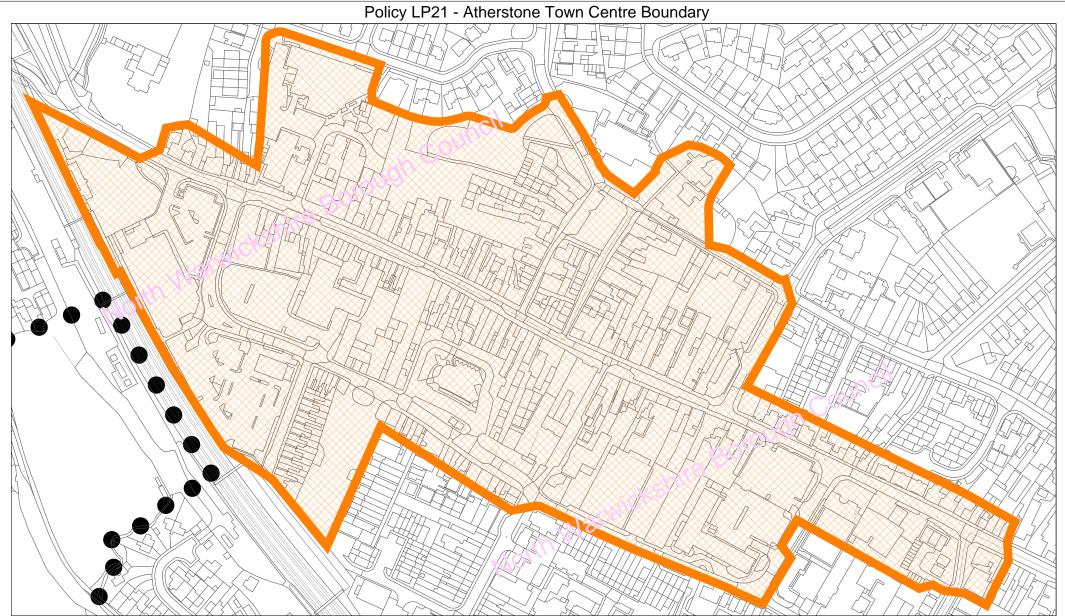
North Warwickshire Borough Council



Area outlined in green dash subject to Plan Policy LP18



2021Ordnance Survey100017910



Date:03:09:21 North Warwickshire Local Plan Scale: 1:2750 Adopted September 2021 AtherstoneTown Centre Boundary



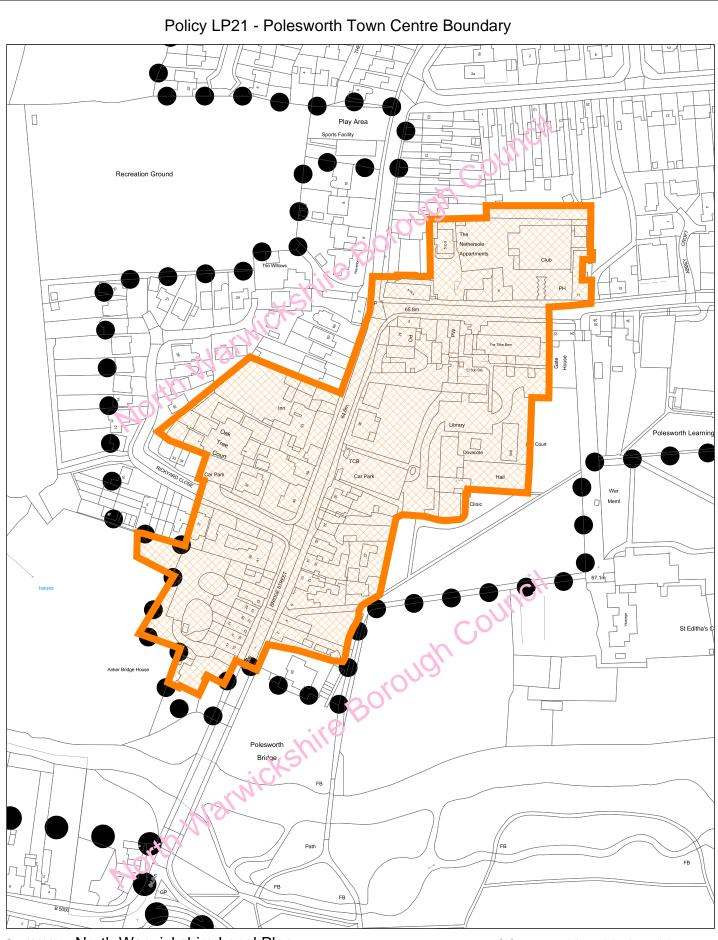
North Warwickshire Borough Council



Town Centre Boundary



(C) Crown copyright and database rights 2021 Ordnance Survey 100017910





North Warwickshire Local Plan Adopted September 2021 Polesworth Town Centre Boundary

© Crown copyright and database rights 2021 Ordnance Survey 100017910

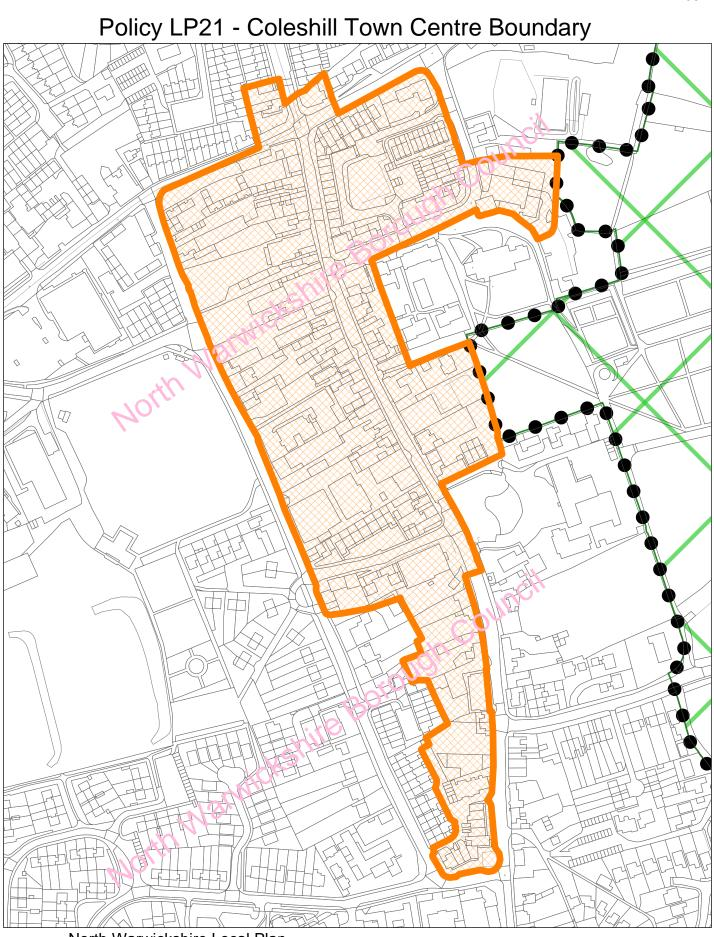


North Warwickshire Borough Council



Town Centre Boundary





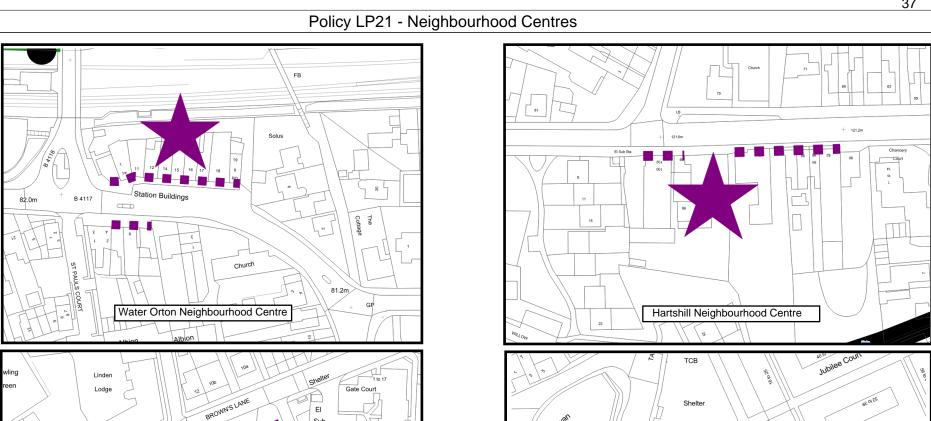
Date:03:09:21 North Warwickshire Local Plan Scale: 1:2750 Adopted September 2021 Coleshill Town Centre Boundary

© Crown copyright and database rights 2021 Ordnance Survey 100017910

North Warwickshire Borough Council

Town Centre Boundary





BROWN'S LANE White Swan Sub PHI Sta LB PC 125 19 Oasis 105 Dordon Neighbourhood Centre Kingsbury Neighbourhood Centre 75

Date:03:09:21 North Warwickshire Local Plan Adopted September 2021 Neighbourhood Centres



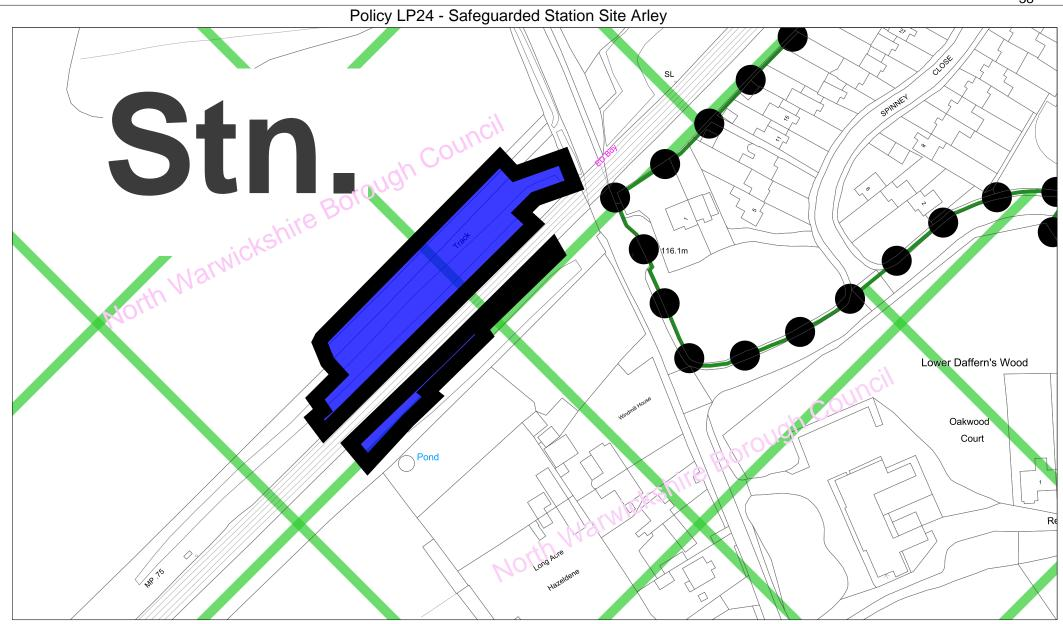
North Warwickshire **Borough Council** 



Neighbourhood Centres



(C) Crown copyright and database rights 2021 Ordnance Survey 100017910



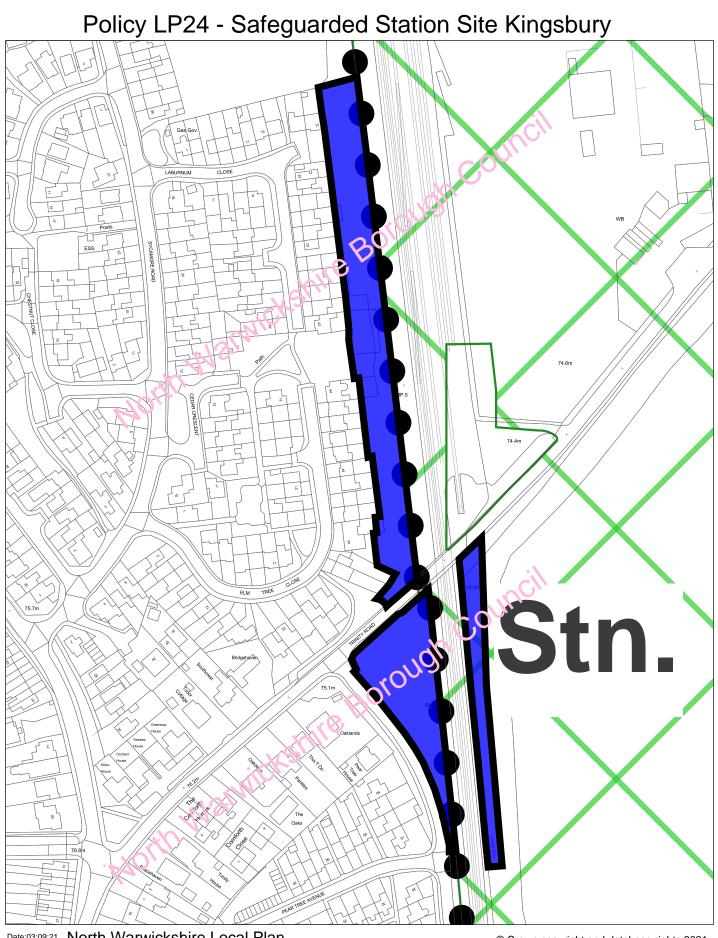
Date:03:09:21 Scale: 1:1250

North Warwickshire Local Plan Adopted September 2021 Arley Safeguarded Station site



North Warwickshire Borough Council (C) Crown copyright and database rights 2021 Ordnance Survey 100017910



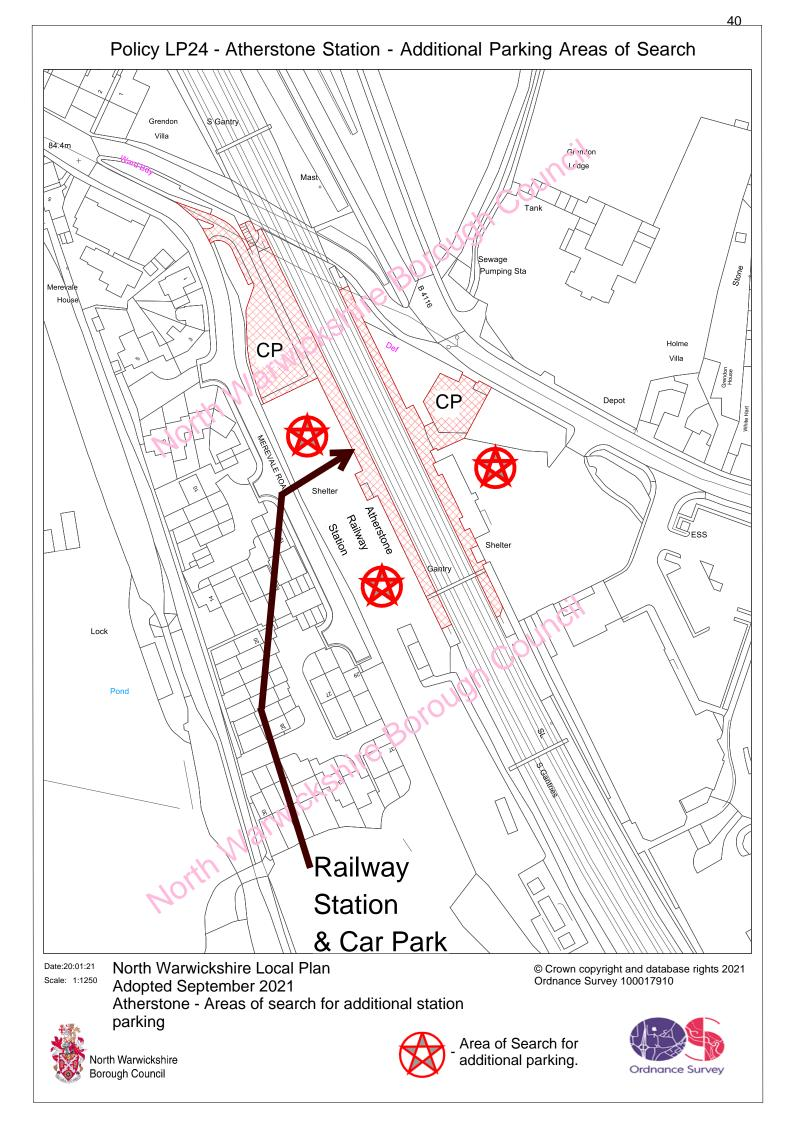


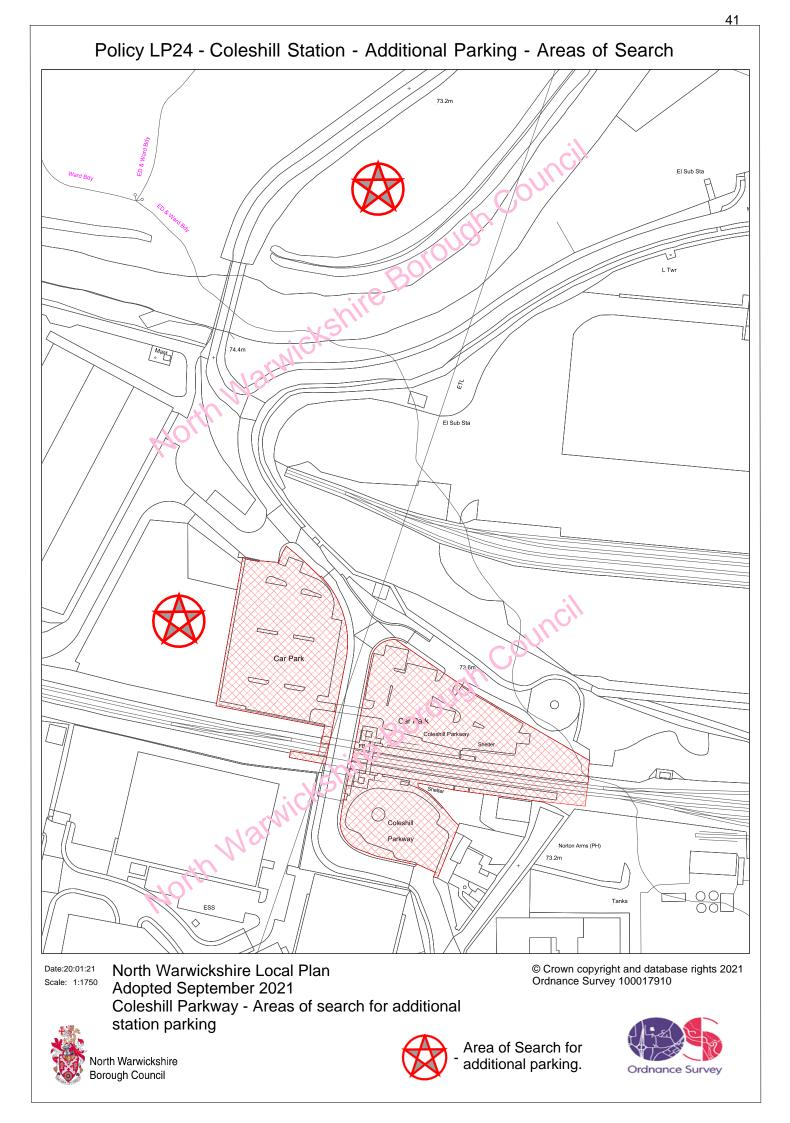
Date:03:09:21 North Warwickshire Local Plan Scale: 1:2000 Adopted September 2021 Kingsbury Safeguarded Station site

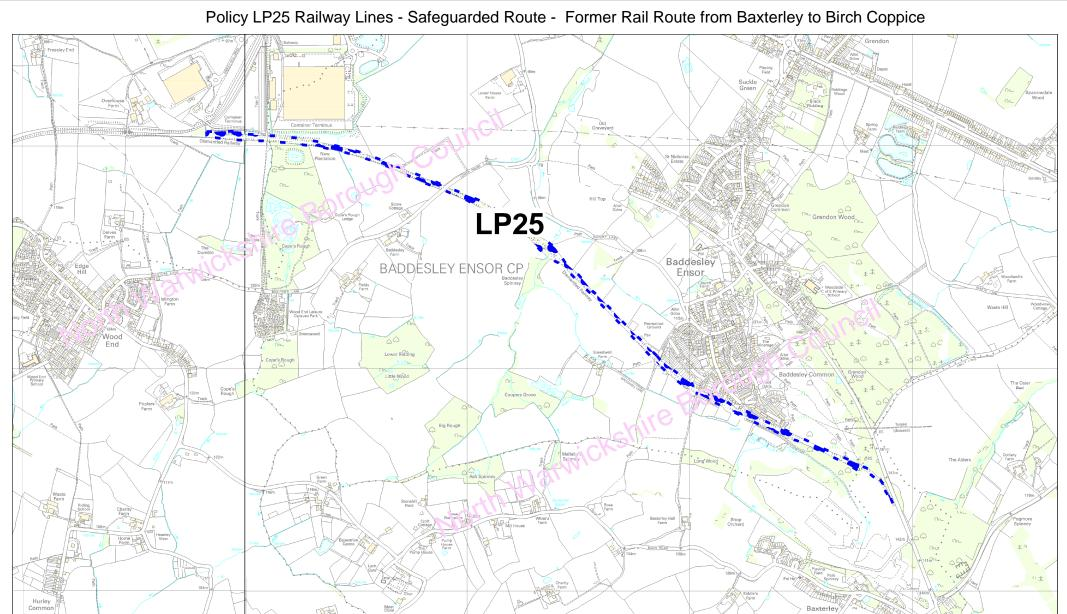


North Warwickshire Borough Council © Crown copyright and database rights 2021 Ordnance Survey 100017910







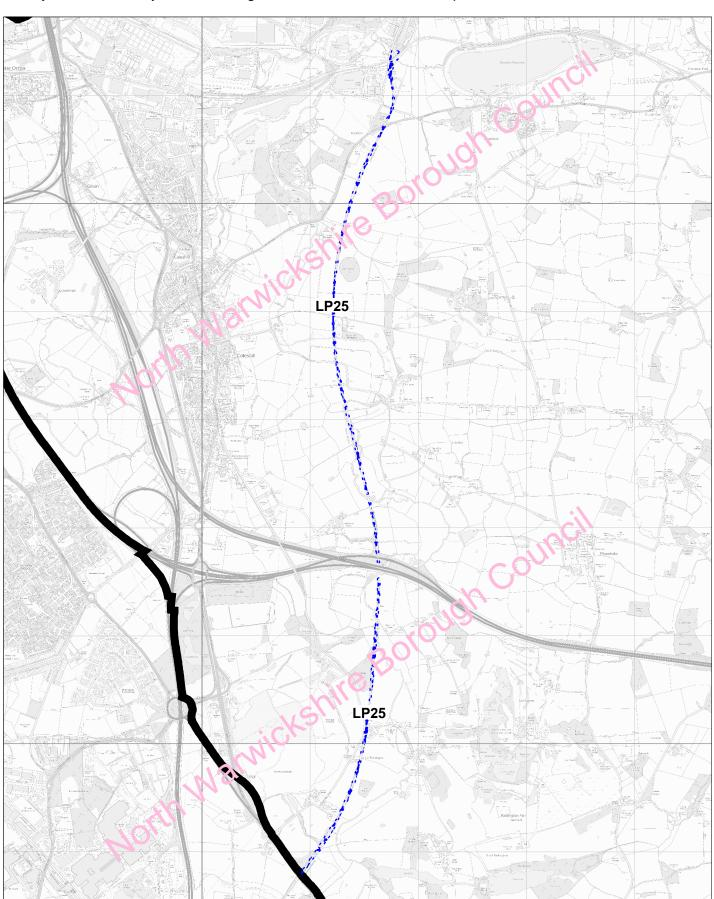


## North Warwickshire Local Plan Adopted September 2021 Baxterley to Birch Coppice - Safeguarded Route

North Warwickshire Borough Council

(C) Crown copyright and database rights 2021 Ordnance Survey 100017910



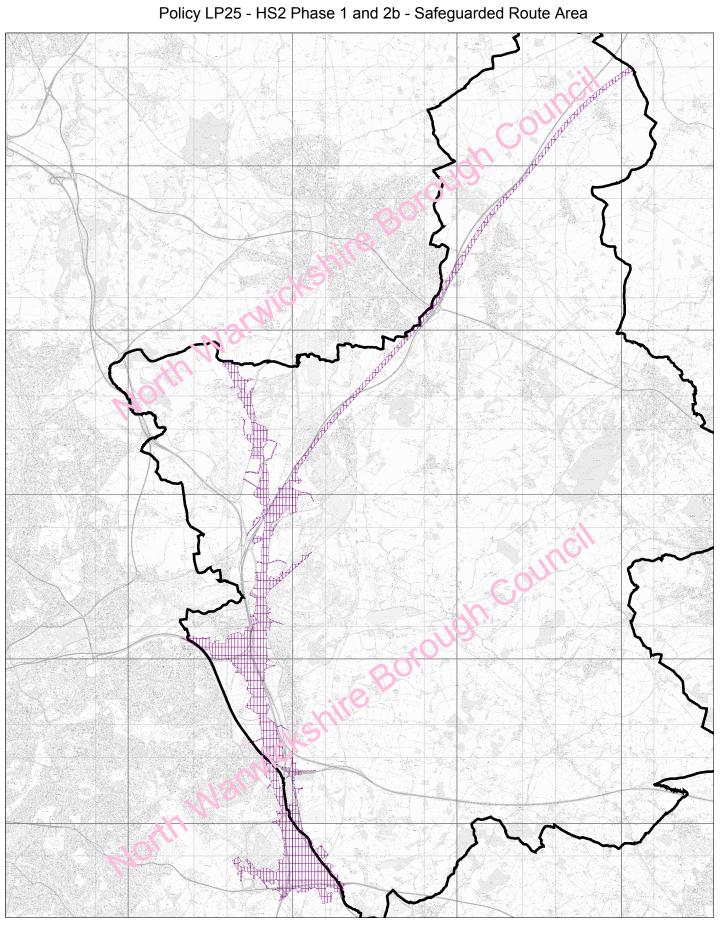


## Policy LP25 - Railway Lines - Safeguarded Route - Former Hampton in Arden to Whitacre Rail Route

North Warwickshire Local Plan Adopted September 2021 Hampton in Arden to Whitacre - Safeguarded Route

North Warwickshire Borough Council © Crown copyright and database rights 2021 Ordnance Survey 100017910





North Warwickshire Local Plan Adopted September 2021 HS2 Safeguarded Route



© Crown copyright and database rights 2021 Ordnance Survey 100017910

