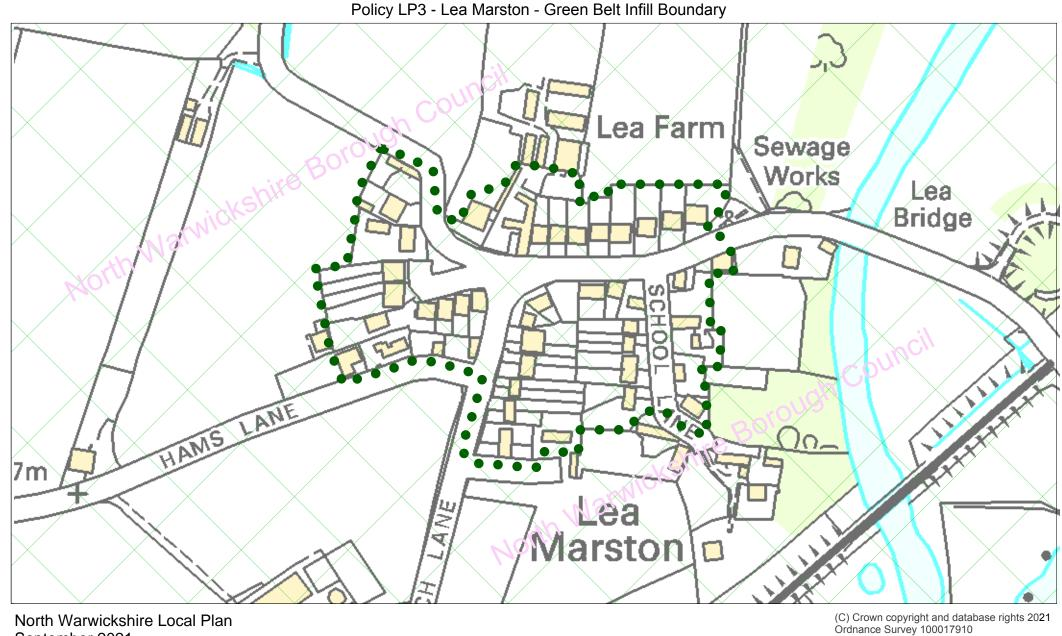
# List of Maps (from Table of Contents)

30.Lea Marston_Green Belt Infill Boundary_ Site Proposals 2021	2
31. Middleton_Green Belt Infill Boundary_2021	3
32. Strategic Gap 2021	4
33. Kingsbury Water Park_Site Proposals 2021	5
34. Atherstone Town Centre Boundary 2021	6
35. Polesworth Town Centre Boundary 2021	7
36. Coleshill town centre boundary 2021	8
37. Neighbourhood Centres Landscape 2021	9
38. Safeguarded Station Site Arley 2021	10
39. Safeguarded station Site Kingsbury 2021	11
40. & 41. Policy LP26 Additional Station parking areas of search	12
1 - Atherstone Station-Additional Parking Areas of Search	12
2 - Coleshill Station - Additional Parking - Areas of Search	13
42.Safeguarded_Route_Former_Baxterley_to_Birch_Coppice_Site Proposals 2021	14
43. Safeguarded Route - Former Hampton in Arden to Whitacre Rail Route 2021	15
44. HS2 Phase 1 and 2b 2021	16



North Warwickshire Local Plan September 2021 LP3 - Lea Marston - Green Belt Infill Boundary Boundary

Green Belt shown hatched.

Green Belt Infill boundary shown dotted green





## Policy LP3 - Middleton - Green Belt Infill Boundary



North Warwickshire Local Plan September 2021 LP3 - Middleton - Green Belt Infill Boundary

Green Belt shown hatched. Green Belt Infill boundary shown dotted green.





# Policy LP5 - Strategic Gap H13 Н7 © Crown copyright and database rights 2021 Ordnance Survey 100017910 Date:02:09:21 North Warwickshire Local Plan

North Warwickshire Borough Council

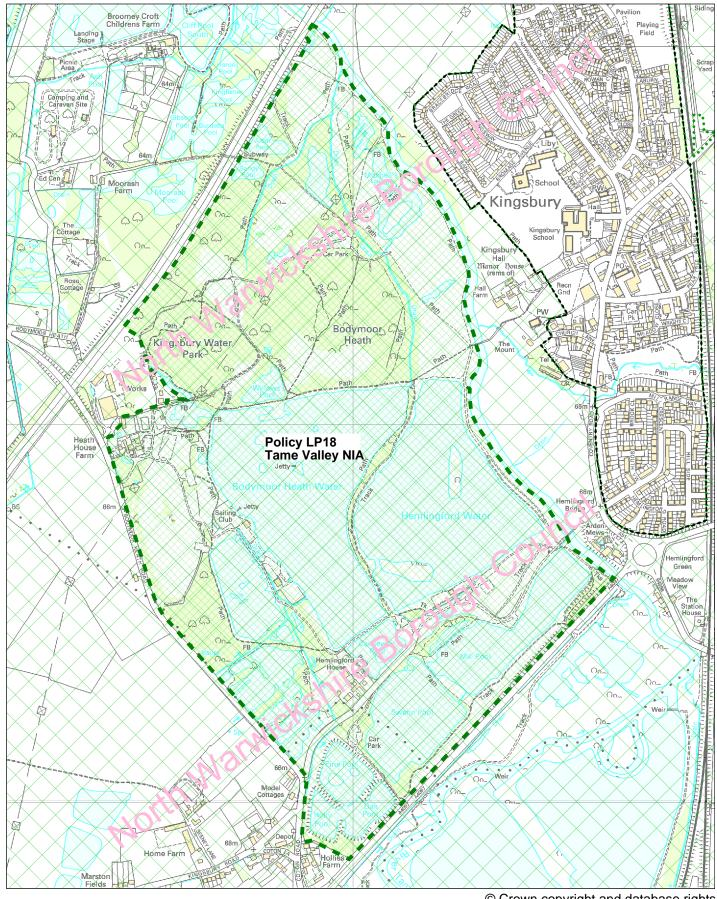
September 2021 LP5 - Strategic Gap

Scale: 1:18000

Strategic Gap
- shown green dash-dot, red boundary

Ordnance Survey

### Policy LP18 - Tame Valley Wetlands NIA including Kingsbury Water Park



North Warwickshire Local Plan September 2021 © Crown copyright and database rights 2021Ordnance Survey100017910

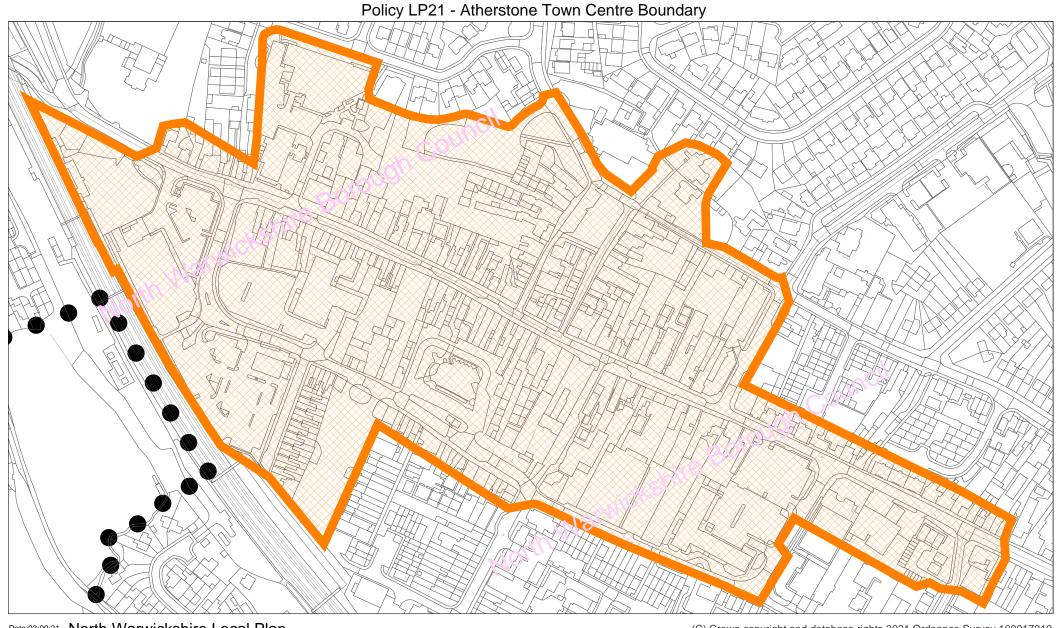
LP18 - Tame Valley Wetlands NIA including Kingsbury Water Park





Area outlined in green dash subject to Plan Policy LP18





Date:03:09:21 North Warwickshire Local Plan Scale: 1:2750 September 2021 LP21 - Town Centre Boundary

(C) Crown copyright and database rights 2021 Ordnance Survey 100017910

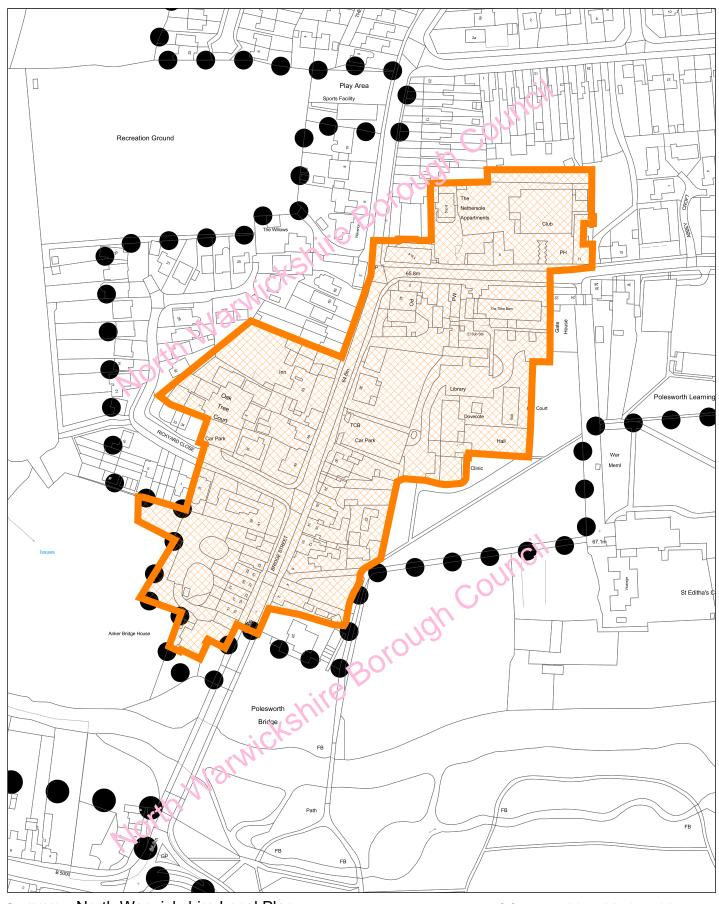




**Town Centre Boundary** 



### Policy LP21 - Polesworth Town Centre Boundary



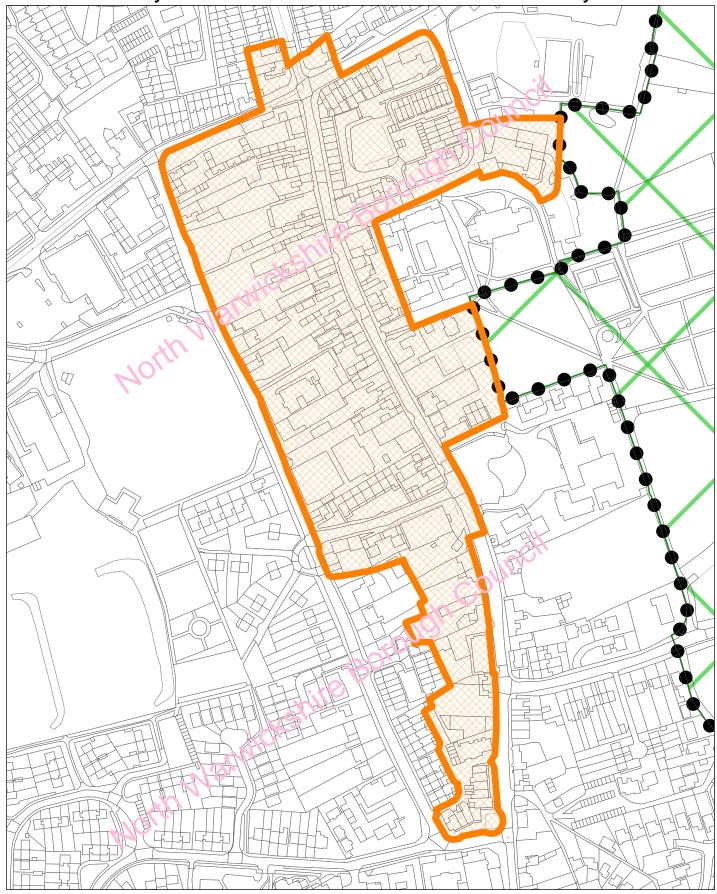
Date:03:09:21 Scale: 1:2000 North Warwickshire Local Plan September 2021 LP21 - Town Centre Boundary







# Policy LP21 - Coleshill Town Centre Boundary



Date:03:09:21 Scale: 1:2750

North Warwickshire Local Plan September 2021 LP21 - Town Centre Boundary

© Crown copyright and database rights 2021 Ordnance Survey 100017910

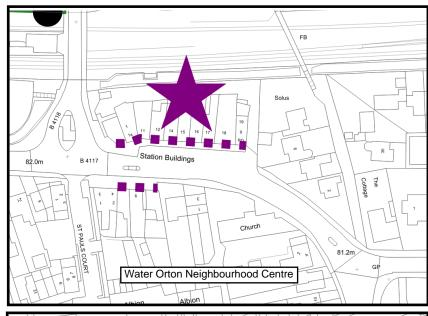


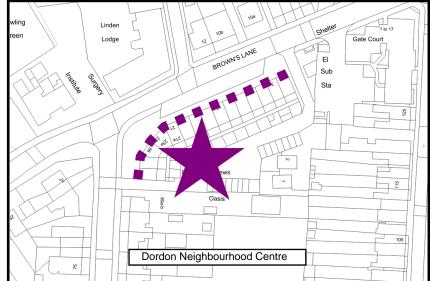


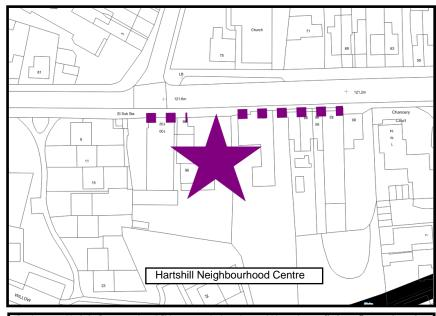
Town Centre Boundary



# Policy LP21 - Neighbourhood Centres



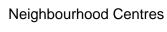




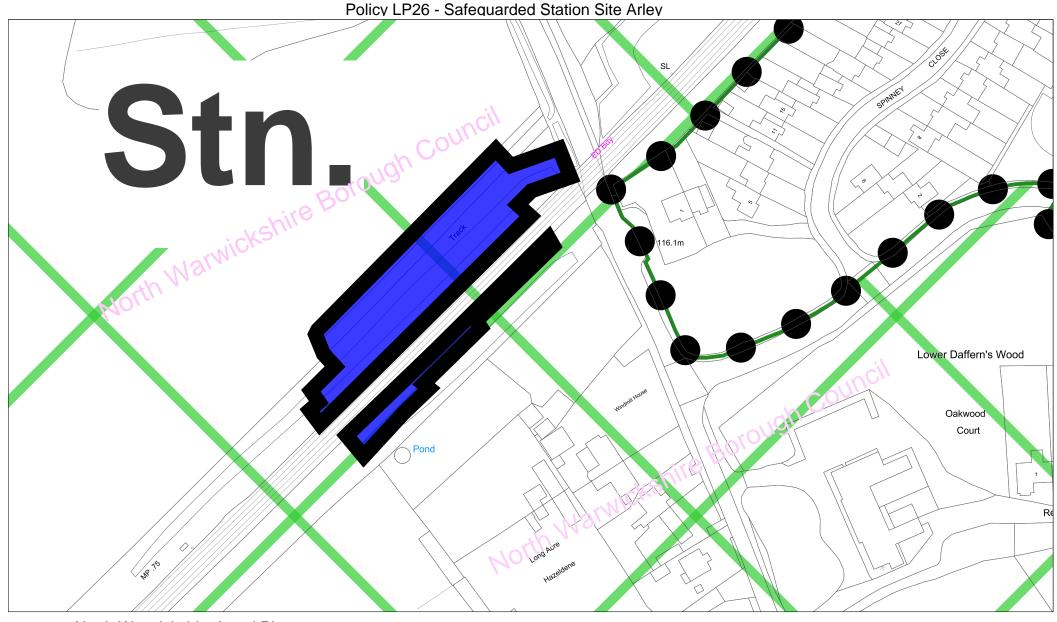


Date:03:09:21 North Warwickshire Local Plan September 2021 LP21 - Neighbourhood Centres









Date:03:09:21 Scale: 1:1250 North Warwickshire Local Plan September 2021 LP26 - Safeguarded Station sites





# Policy LP26 - Safeguarded Station Site Kingsbury

Scale: 1:2000 Septemb

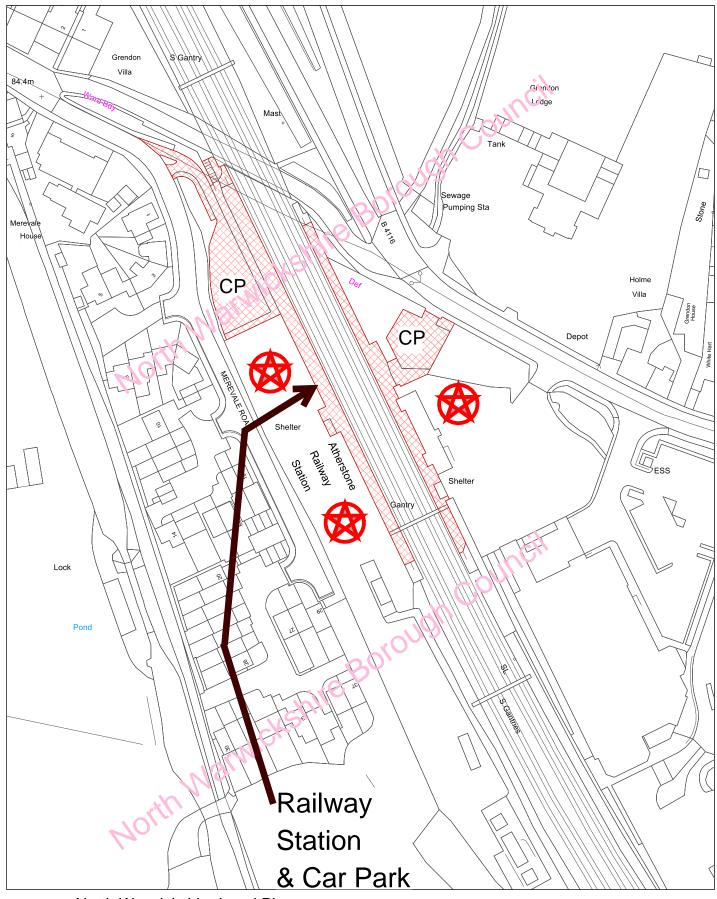
North Warwickshire Local Plan September 2021

LP26 - Safeguarded Station sites





### Policy LP26 - Atherstone Station - Additional Parking Areas of Search



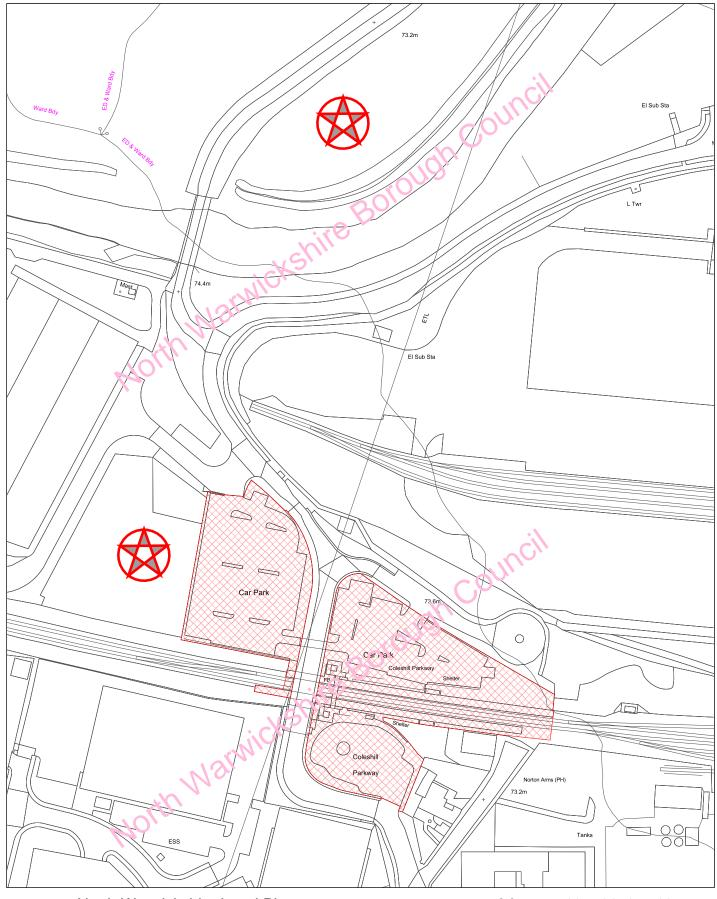
Date:20:01:21 Scale: 1:1250 North Warwickshire Local Plan September 2021 LP26 - Areas of search for additional station parking







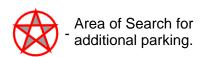
## Policy LP26 - Coleshill Station - Additional Parking - Areas of Search



Date:20:01:21 Scale: 1:1750 North Warwickshire Local Plan September 2021

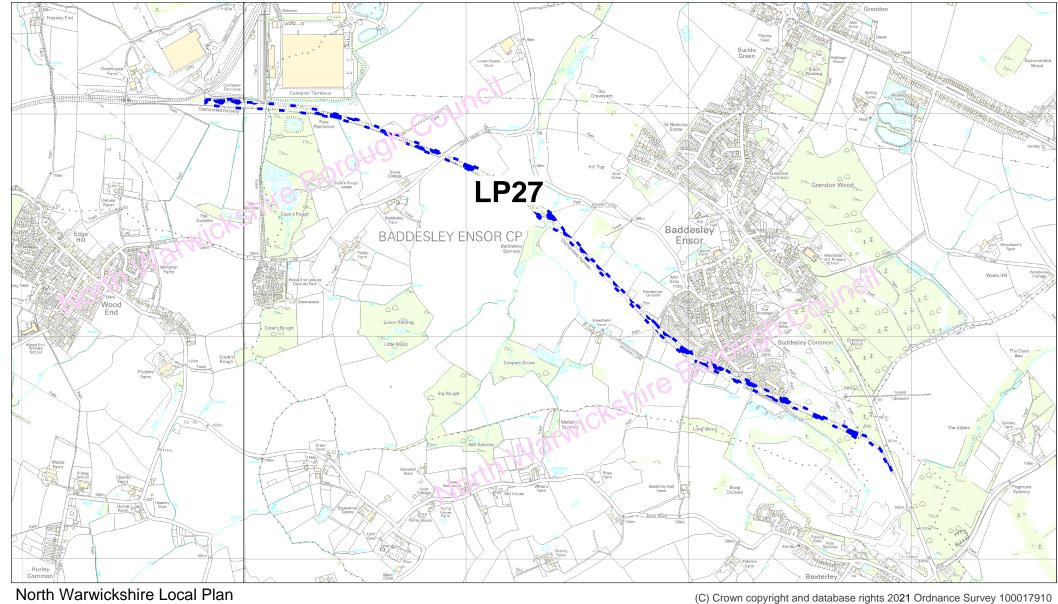
LP26 - Areas of search for additional station parking







### Policy LP27 Railway Lines - Safeguarded Route - Former Rail Route from Baxterley to Birch Coppice



North Warwickshire Local Plan September 2021

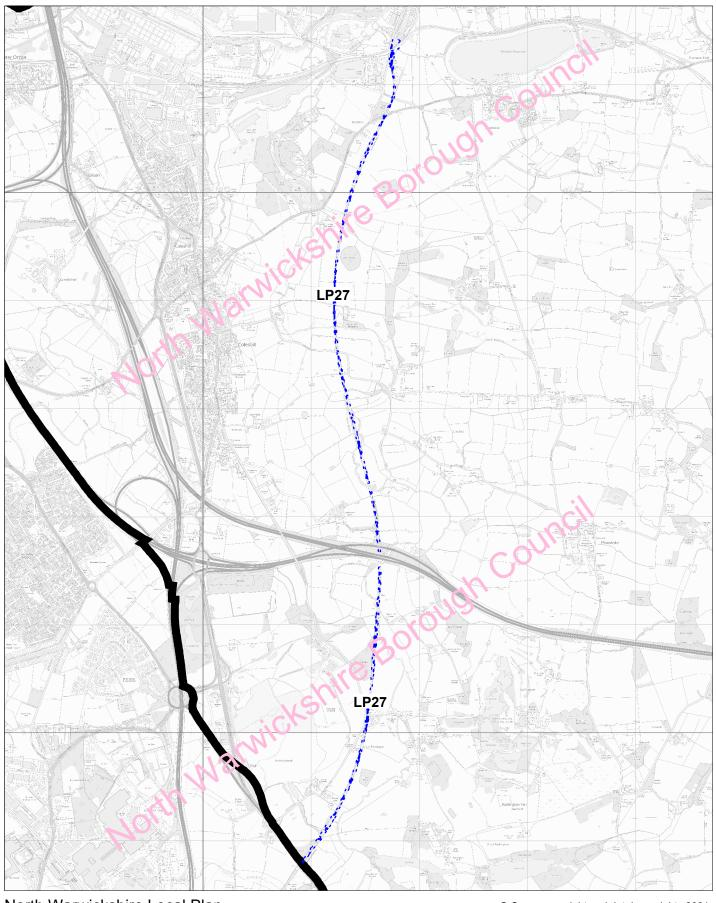
LP27 - Railway Lines - Safeguarded Route



(6) 5:5:11 555, 19:11 4:14 44,45455 19:16 252



Policy LP27 - Railway Lines - Safeguarded Route - Former Hampton in Arden to Whitacre Rail Route

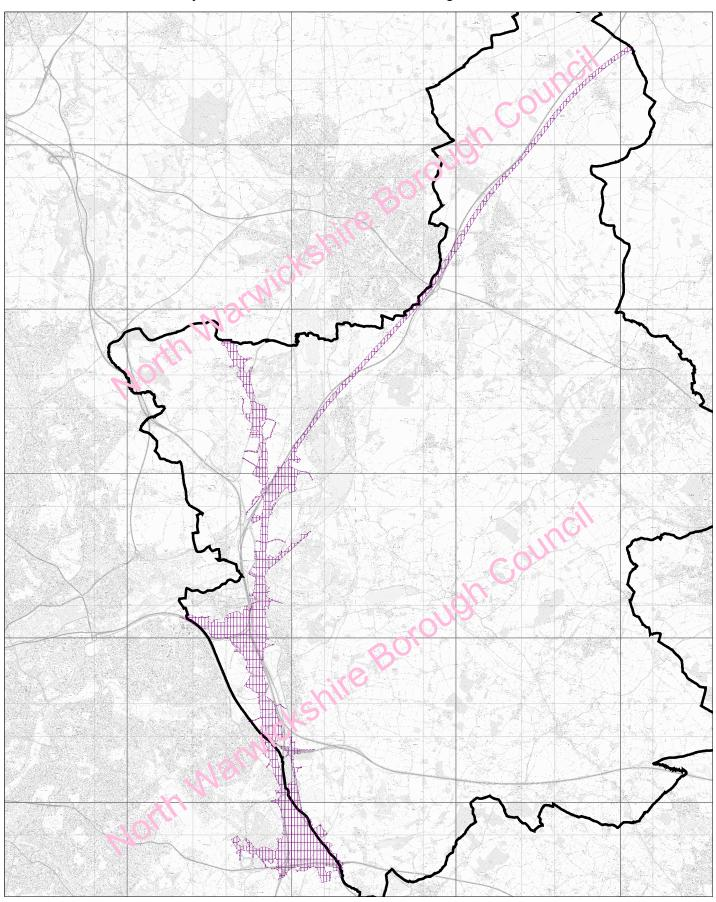


North Warwickshire Local Plan September 2021 LP27 - Railway Lines - Safeguarded Route





### Policy LP27 - HS2 Phase 1 and 2b - Safeguarded Route Area



North Warwickshire Local Plan September 2021 LP27 - Railway Lines - HS2 Safeguarded Route



