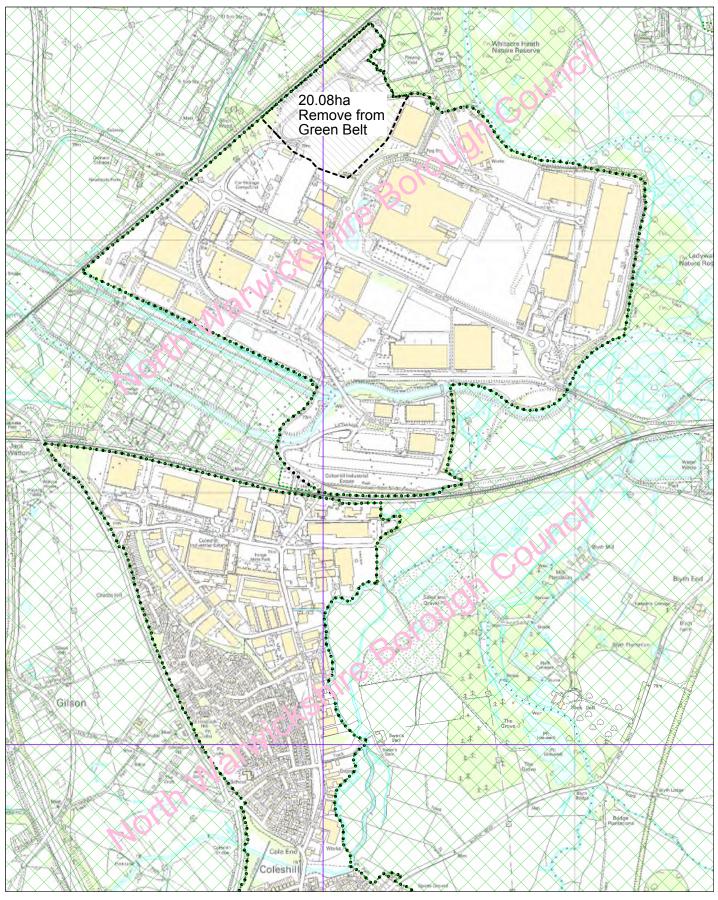


North Warwickshire Draft Submission Local Plan Executive Board October 2017 Site Proposals

North Warwickshire Borough Council



### Coleshill north & Hams Hall - Site Proposals Housing & Employment

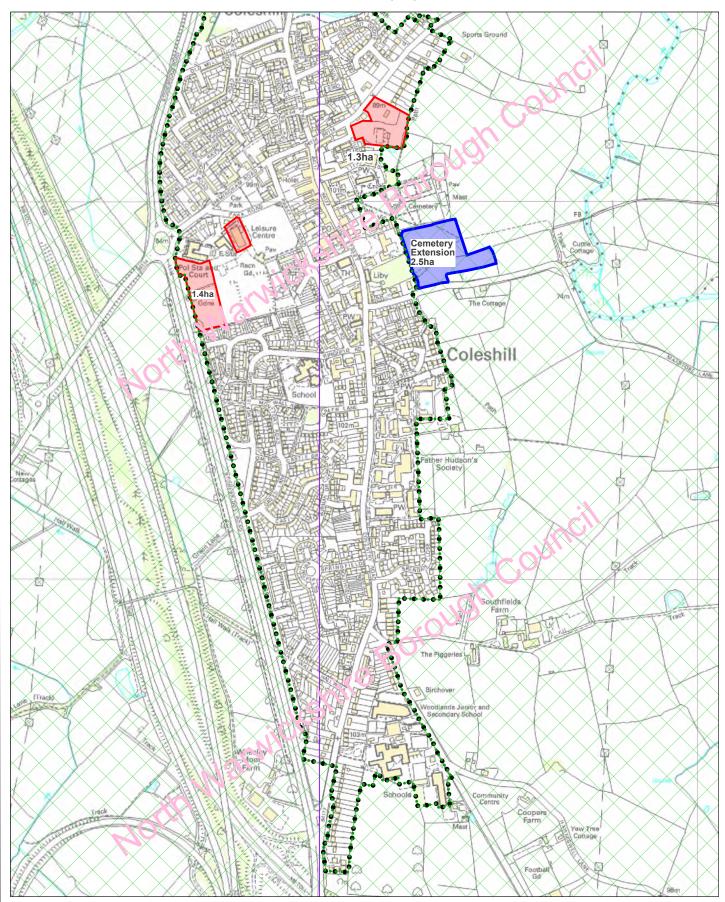


North Warwickshire Draft Submission Local Plan Executive Board October 2017





#### Coleshill south - site proposals

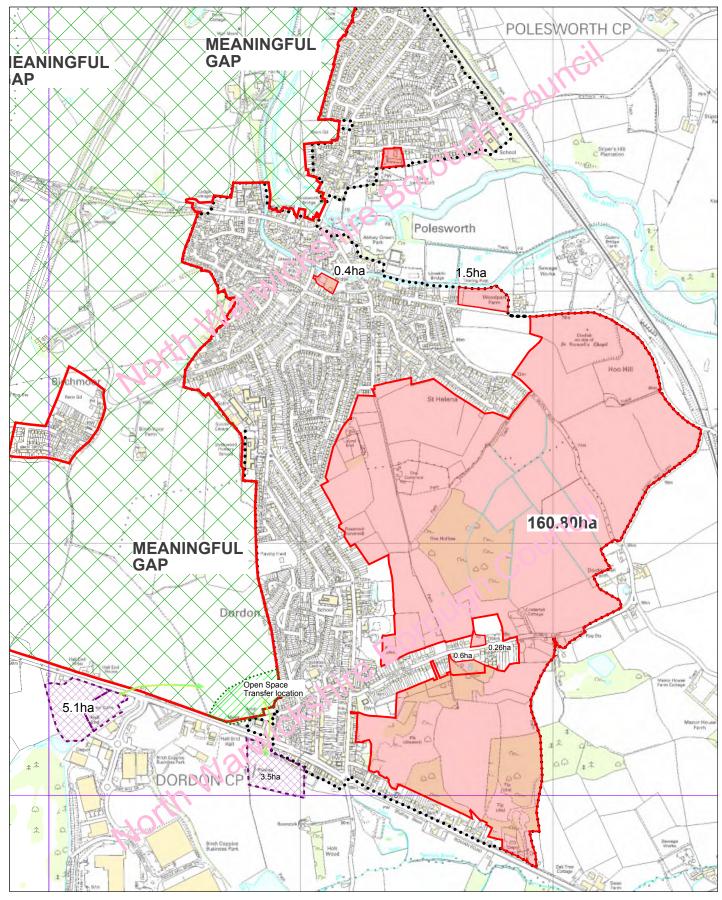


North Warwickshire Draft Submission Local Plan Executive Board October 2017





## Dordon & Polesworth Site Proposals - Housing & Employment

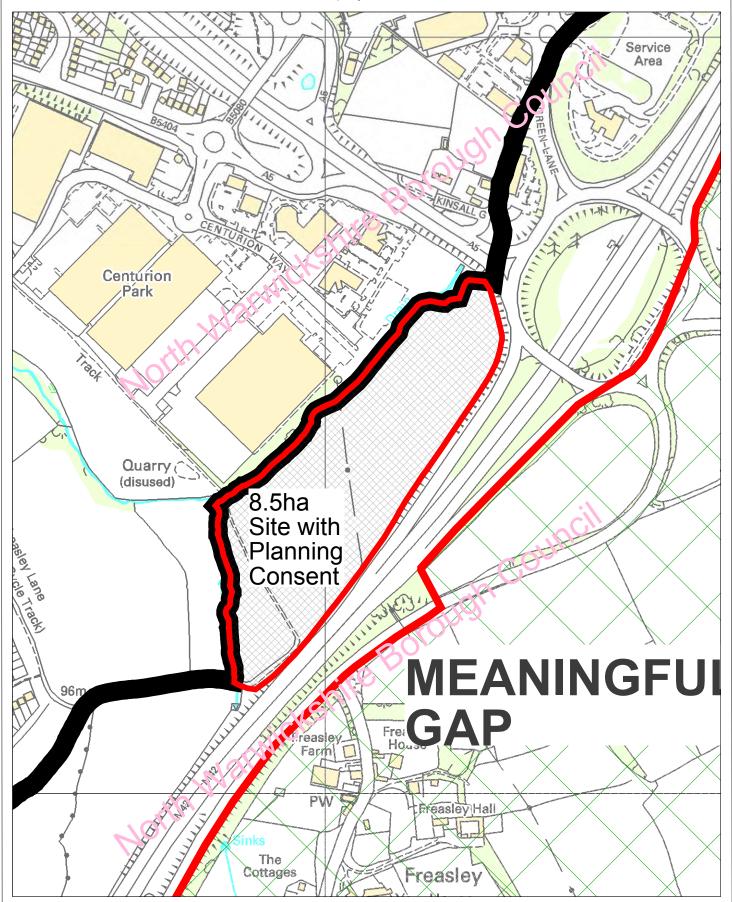


North Warwickshire Draft Submission Local Plan Executive Board October 2017





#### Centurion Park Employment Land - Dordon



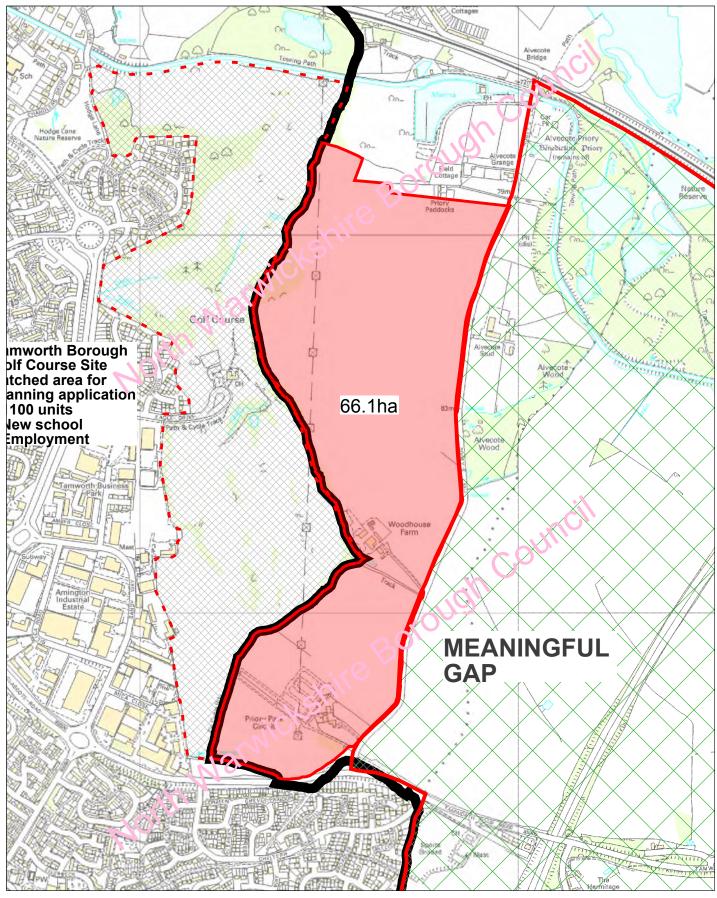
North Warwickshire Draft Submission Local Plan Executive Board October 2017 Site Proposals

 $\ \ \, \ \ \,$  Crown copyright and database rights 2016 Ordnance Survey 100017910





### Land adjoining Tamworth, west of Robey's Lane



North Warwickshire Draft Submission Local Plan Executive Board October 2017 Site Proposals





## Lindridge Rd, Langley SUE addition, Wishaw Langley Pool Langley Mill Cottages Largiey Pool Junior Cottage Toll Stat 6.7ha Regan Court Soma House The Kennels Brockhurst Farm Galanthus Ardroe Langley SUE Birmingham Local Plan Allocation The Knoll Holly Lane

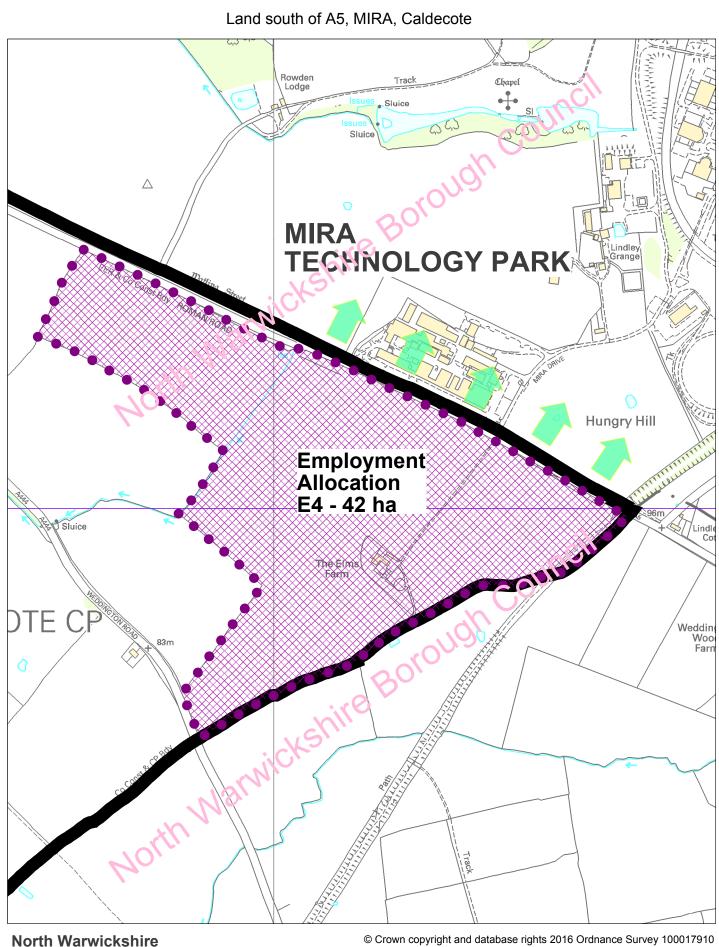
North Warwickshire Draft Submission Local Plan Executive Board October 2017 Site Proposals

 $\ensuremath{^{\odot}}$  Crown copyright and database rights 2016 Ordnance Survey 100017910



Green Belt release. To be developed as part of Langley SUE





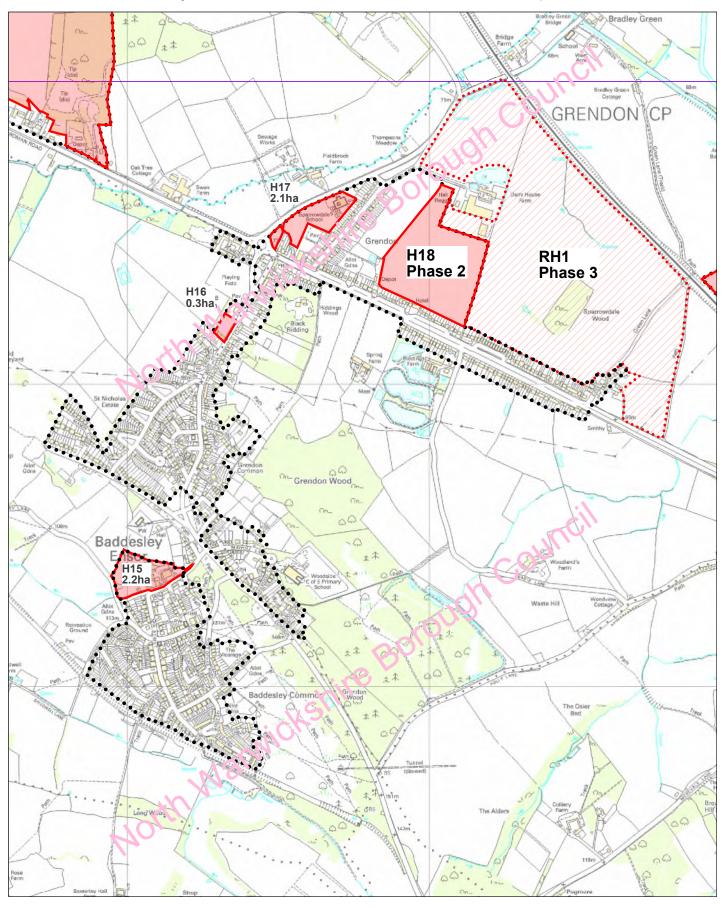
**Draft Submission Local Plan Executive Board October 2017**  © Crown copyright and database rights 2016 Ordnance Survey 100017910

**Employment Land Allocation E4** 





### Baddesley Ensor & Grendon - Allocated & Reserved Site Proposals



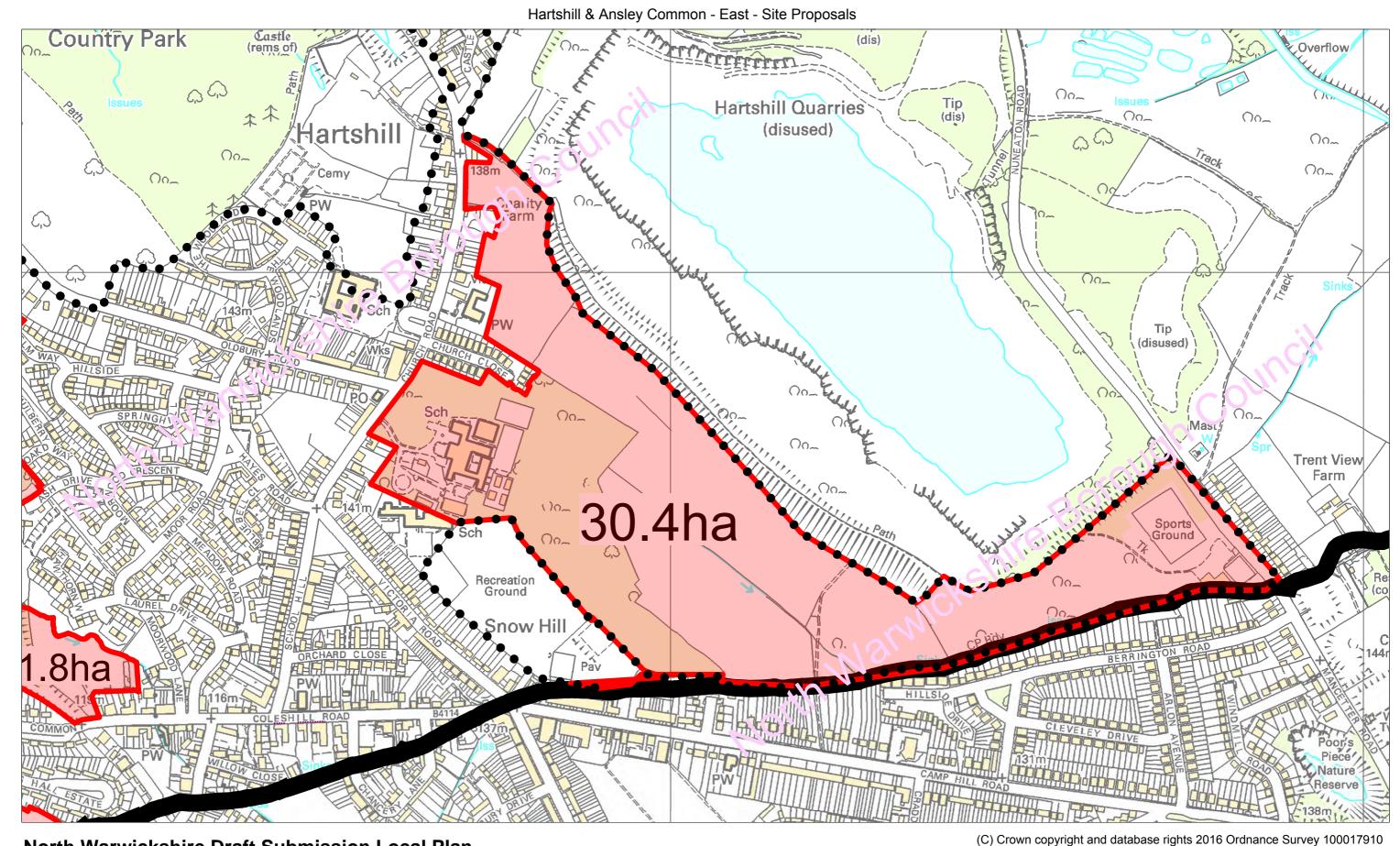
North Warwickshire © Crown copyright and database rights 2016 Ordnance Survey 100017910

Draft Submission Local Plan

Executive Board October 2017 Reserved Site RH1 shown hatched







North Warwickshire Draft Submission Local Plan Executive Board October 2017 Site Proposals

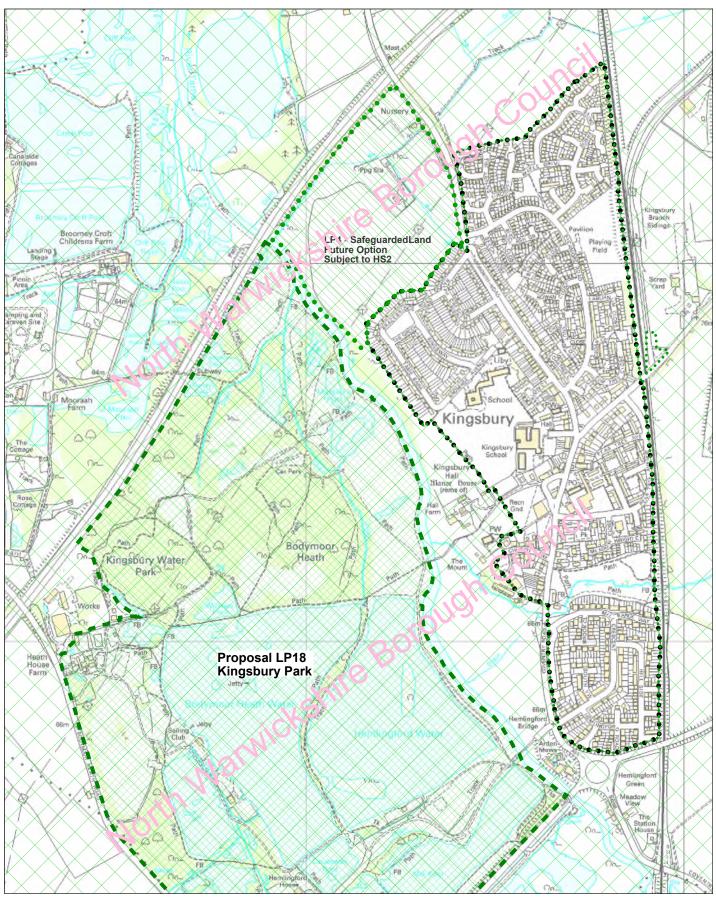
## Hartshill & Ansley Common West - Allocated and Reserved Site Proposals Slack's Farm Workings Seven Foot Wood (disused) Farm Workings (disused) RH2 21.6ha Ansley Park H20 17.2ha Sports Ground Plough Hil Chapel End

North Warwickshire Draft Submission Local Plan Executive Board October 2017 Site Proposals (C) Crown copyright and database rights 2016 Ordnance Survey 100017910

H20 developable area hatched. RH2 Reserved Site



Kingsbury - Safeguarded Land and Development Boundary



North Warwickshire Draft Submission Local Plan Executive Board October 2017





## New Arley - Development Boundary Recre Grot Allot Gdns Fir Tree Farm Allot Gdns On\_ Recn G Springhil Latustrial Park Daffern's Recn Gd 133m Wood New Arley 141m Still Oakwood House Waters Heath. El Sub Sta Spring Hill PW 🔷 149m

North Warwickshire
Draft Submission Local Plan
Executive Board October 2017

(C) Crown copyright and database rights 2016 Ordnance Survey 100017910

**Development Boundary maintained** 





# Old Arley - Development Boundary 不 Gay Hill Wood Farm Playing Fields Arley Hall Farm Old Arley Arley Sports Centre Recn Gd Sprinahil/Industri © Crown copyright and database rights 2016 Ordnance Survey 100017910

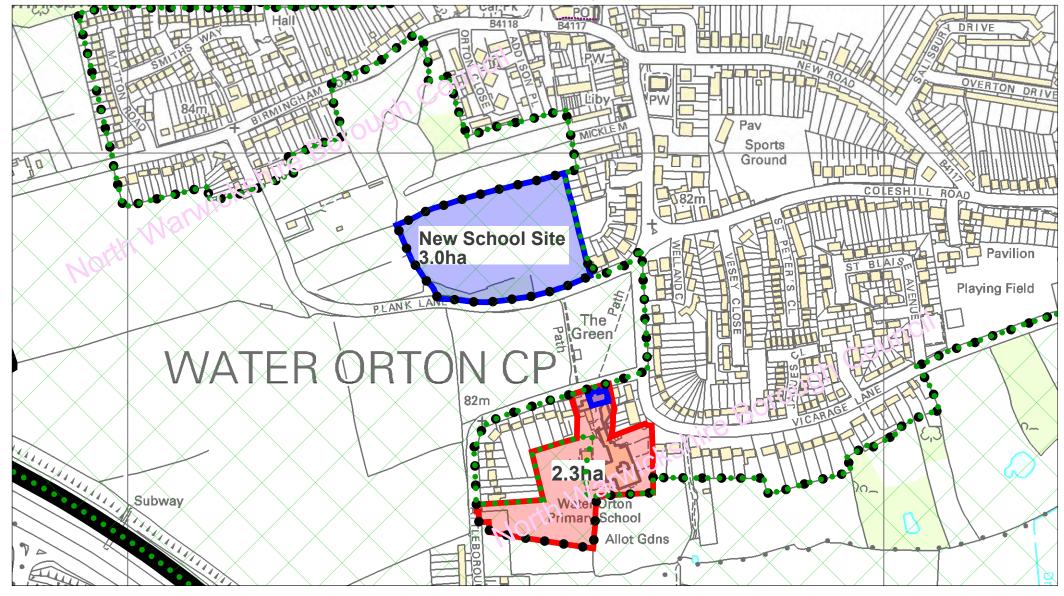
North Warwickshire Draft Submission Local Plan Executive Board October 2017

Development Boundary maintained





### Water Orton - Site Proposals



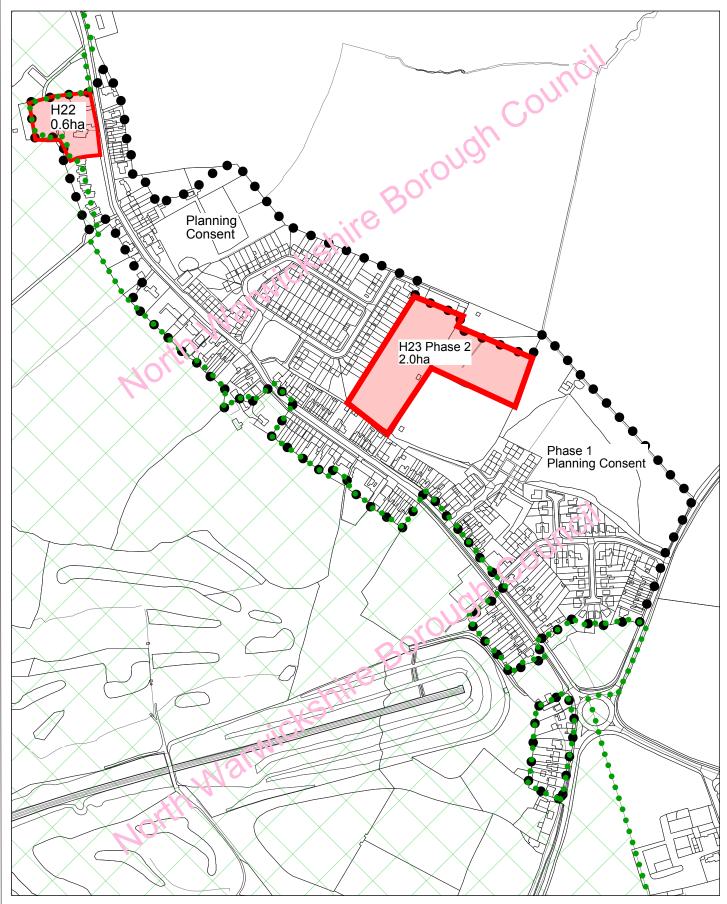
North Warwickshire Draft Submission Local Plan Executive Board October 2017 Site Proposals (C) Crown copyright and database rights 2016 Ordnance Survey 100017910

New school allocation and redevelopment of old school involve Green Belt release.Old school building to be retained.





### Ansley Village - Site Proposals



North Warwickshire Draft Submission Local Plan Executive Board October 2017 © Crown copyright and database rights 2016 Ordnance Survey 100017910

Green Belt shown hatched





# **Austrey Development Boundary** LUSTIEV C of E mary School Sub Sta Ppg Sta New House Farm Croft House Site with planning consent NORTON HILL Mount Pleasant Site with Farm planning consent №81m CINDER LANE North Warwickshire Draft Submission Local Plan © Crown copyright and database rights 2016 Ordnance

**Executive Board October 2017 Site Proposals** 

**Borough Council** 

Survey 100017910

Boundary amended to include sites with planning consent. North Warwickshire



## Curdworth - Proposals Fairview Industrial Estate Curdworth Tunnel Homestead Farm 92m Parndon Highfield Farm Curdworth Bridge/ Moat orth Church Bridge **Eurdworth** Hall Farm Million Market Curdworth Prim School Playing Field Curdworth **Butlers** Croft The Gate North Warwickshire Draft Submission Local Plan © Crown copyright and database rights 2016 Ordnance

**Executive Board October 2017 Site Proposals** 

Survey 100017910

**Development Boundary maintained** 





## Fillongley - Development Boundary Green's Barr Path Farm Leigh FB Preachers Homes 12310 Willsden 118m The Greens 113m Path. Rosne Little London Hillcres Playing Field School THE PROPERTY Fillongley Centre Arden House Castle arri Cottage Hall Springfield House Hobgoblin ane IT New Barn MAN Farm Ring and Bailey Castle (site of) **North Warwickshire** © Crown copyright and database rights 2016 Ordnance Survey 100017910



**Development Boundary Maintained** 





## **Development Boundary for Hurley** Cemy 124m\-93m The Hawthorns Path Grassyard House Hurley Hurley Primary School Peach Cottage/ St Edmonds 89m H **Grange** Chapel Playing Springfield Stables Ppg Sta 92m Ppg Sta Rockingham Fields

North Warwickshire Draft Submission Local Plan Executive Board October 2017 Site Proposals (C) Crown copyright and database rights 2016 Ordnance Survey 100017910

No specific site allocations proposed. Green Belt shown hatched.





# Newton Regis - Site Proposals Newton Regis Hall Newholme **Playing** Field 83m Newton Regis C of E rimary School Rectory Newton ( Farm 78m © Crown copyright and database rights 2016 Ordnance Survey 100017910 North Warwickshire Draft Submission Local Plan **Executive Board October 2017**



**Site Proposals** 



# Piccadilly Development Boundary Whateley Villas It Hall Farm Holt Hall House Hill Brow 89m Workings (disused) Path Sports Ground Ø0~ Track 00-Q'n\_ Ox

North Warwickshire Draft Submission Local Plan Executive Board October 2017 Site Proposals © Crown copyright and database rights 2016 Ordnance Survey 100017910



Green Belt shown hatched.



## Shustoke - Development Boundary TITILI Path LATER TO THE PATH LA PATH NUMBER OF STREET Sailing Club Pier Boat House p Priory Farm Car Park Recn 78m Green Shustoke & of E Farm Primary School Shustoke 吕 86m ()n Long Spinney Cottage Farm Yew Tree

North Warwickshire Draft Submission Local Plan Executive Board October 2017

The Square House

© Crown copyright and database rights 2016 Ordnance Survey 100017910

**Development Boundary Maintained** 



Cottage



# Shuttington - Site Proposals Playing Field Shuttington Farm 00-

North Warwickshire Draft Submission Local Plan Executive Board October 2017 Site Proposals





# Warton - Site Proposals Warton Allot averton louse, 81m Planning Consent Recreation Ground Allot Gdns H26 4.2ha Planning Consent H27 4.5ha 73m

North Warwickshire Draft Submission Local Plan Executive Board October 2017





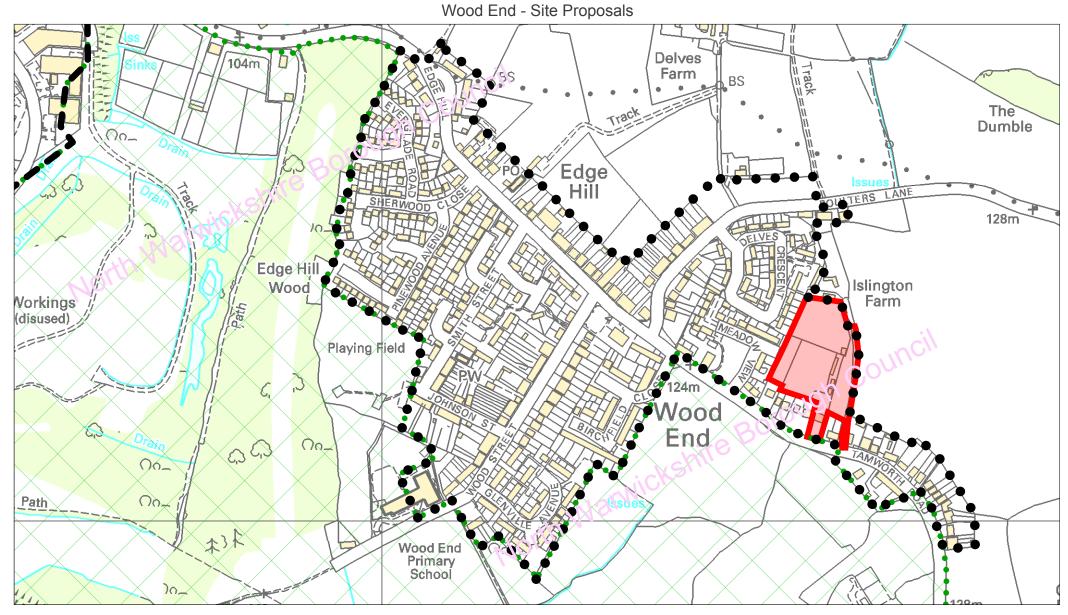
# Whitacre Heath - Development Boundary Langley 68m Cottages Nether Whitacre Heath Bro Fie Pavilion 63 -. Whita FB

North Warwickshire Draft Submission Local Plan Executive Board October 2017 © Crown copyright and database rights 2016 Ordnance Survey 100017910

**Development Boundary Maintained** 







North Warwickshire Draft Submission Local Plan Executive Board October 2017 Site Proposals (C) Crown copyright and database rights 2016 Ordnance Survey 100017910

Green Belt shown hatched.



