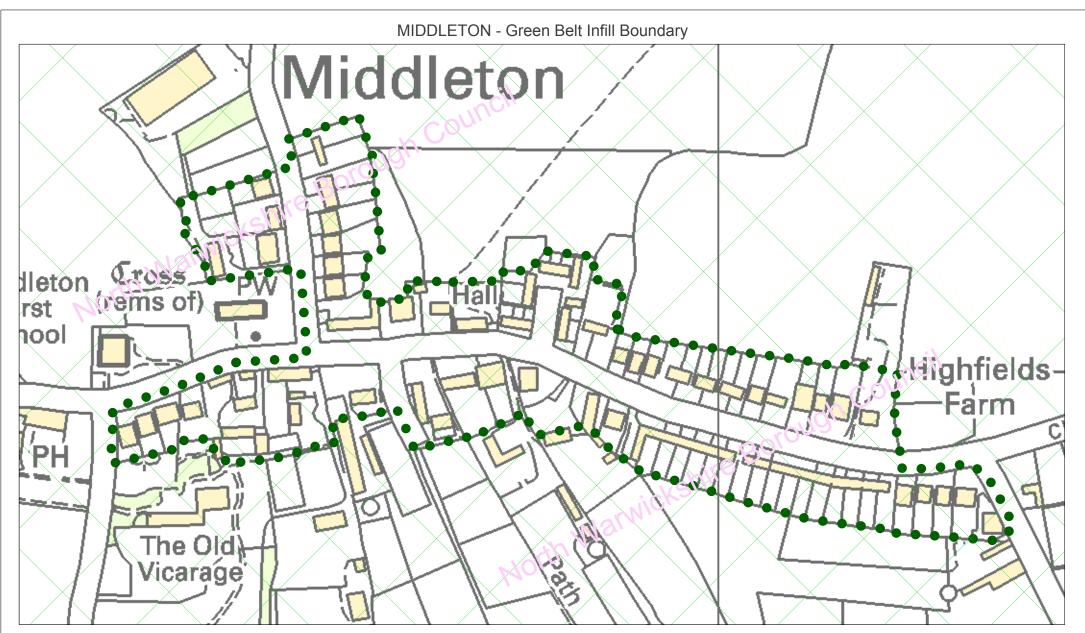


(C) Crown copyright and database rights 2016 Ordnance Survey 100017910

Green Belt shown hatched. Infill boundary dotted.








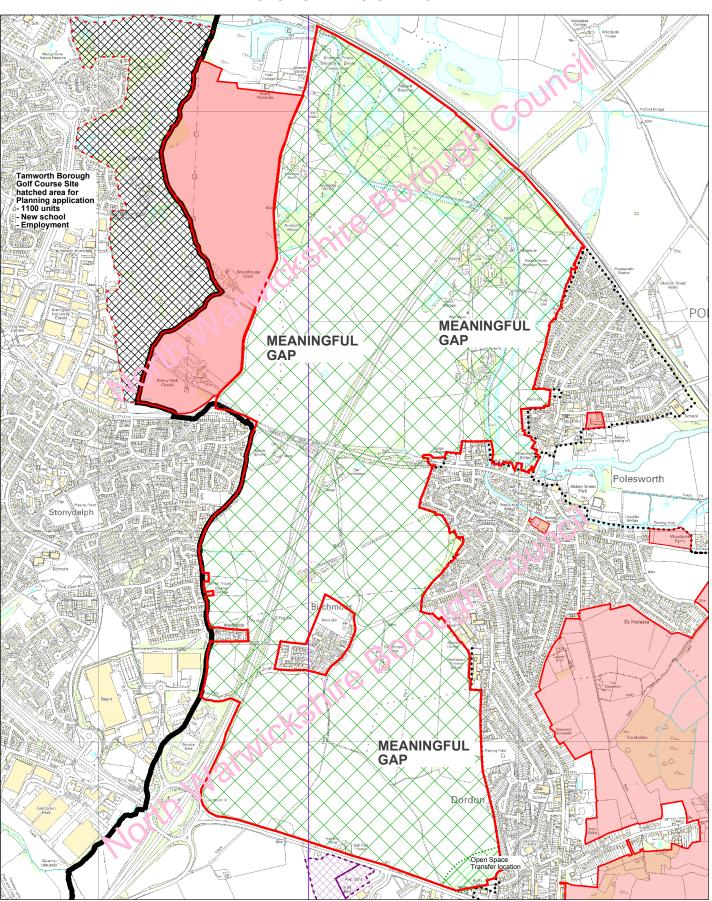
(C) Crown copyright and database rights 2016 Ordnance Survey 100017910

Green Belt shown hatched. Infill boundary dotted.





### MEANINGFUL GAP DESIGNATION AREA

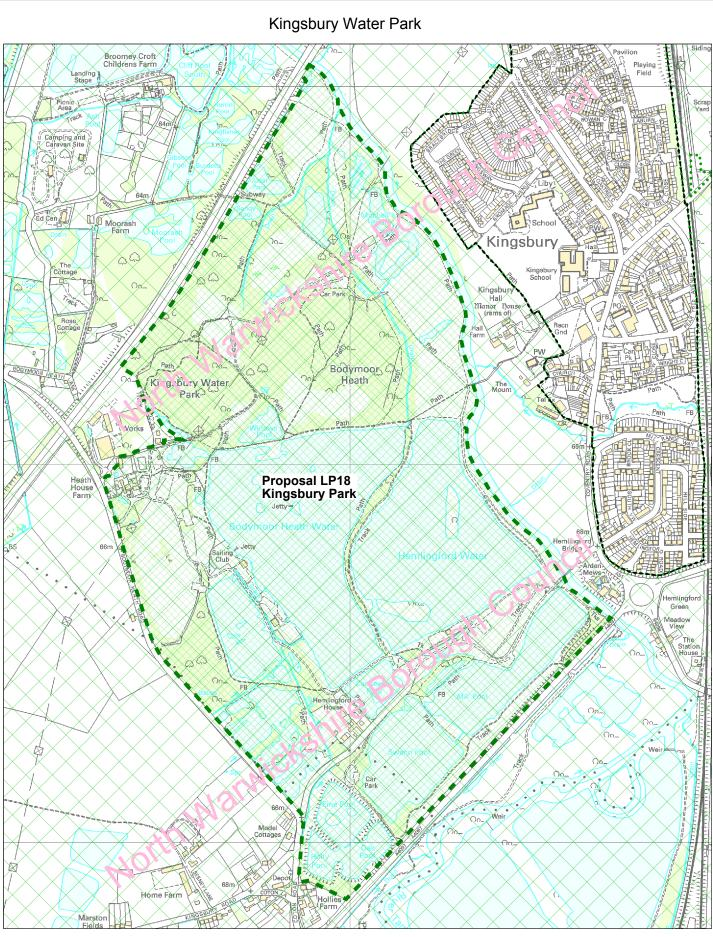


**North Warwickshire Draft Submission Local Plan** Executive Board October 2017 Area of amended Meaningful Gap

North Warwickshire Borough Council

© Crown copyright and database rights 2016 Ordnance Survey 100017910



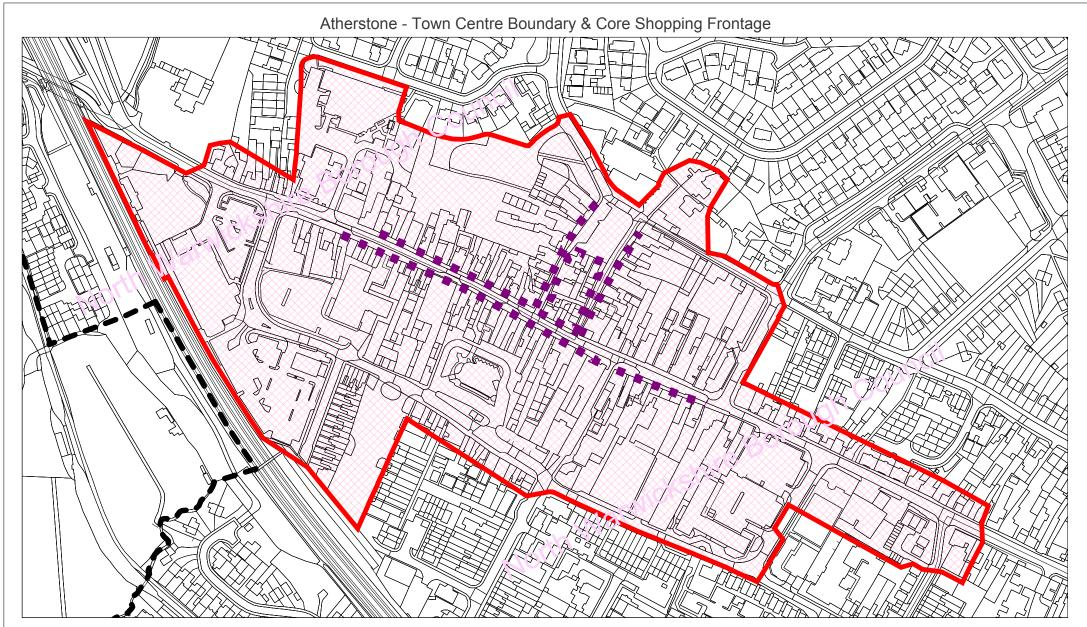


 $\ensuremath{\mathbb{C}}$  Crown copyright and database rights 2016 Ordnance Survey 100017910



Area outlined in green dash subject to Plan Policy LP18



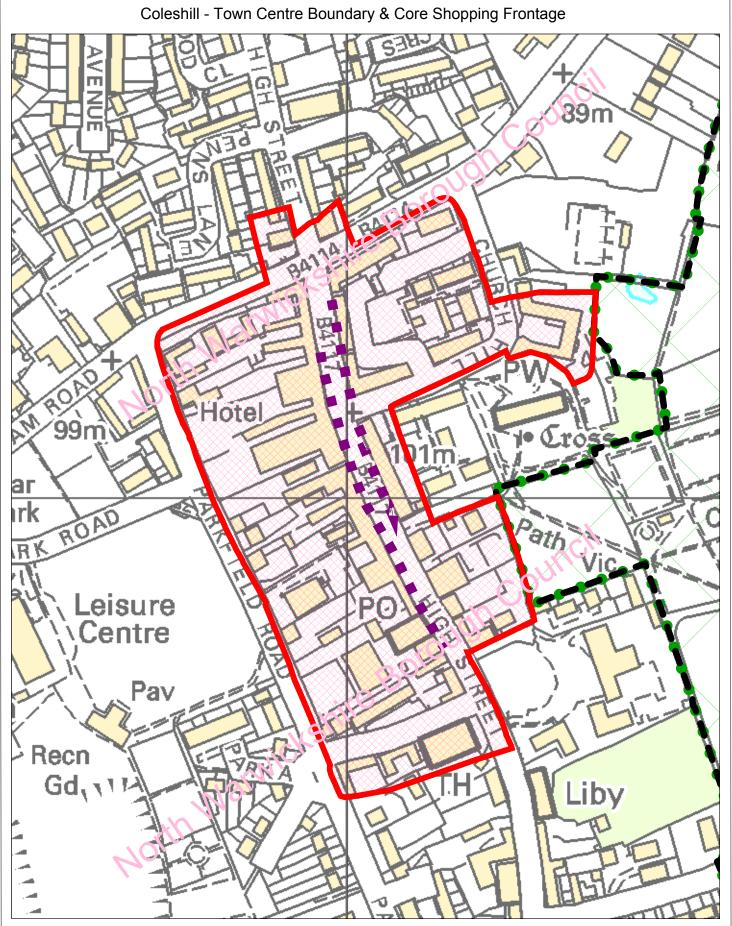


(C) Crown copyright and database rights 2016 Ordnance Survey 100017910

Solid line - Town Centre Boundary, dotted line - Core Shopping Frontage





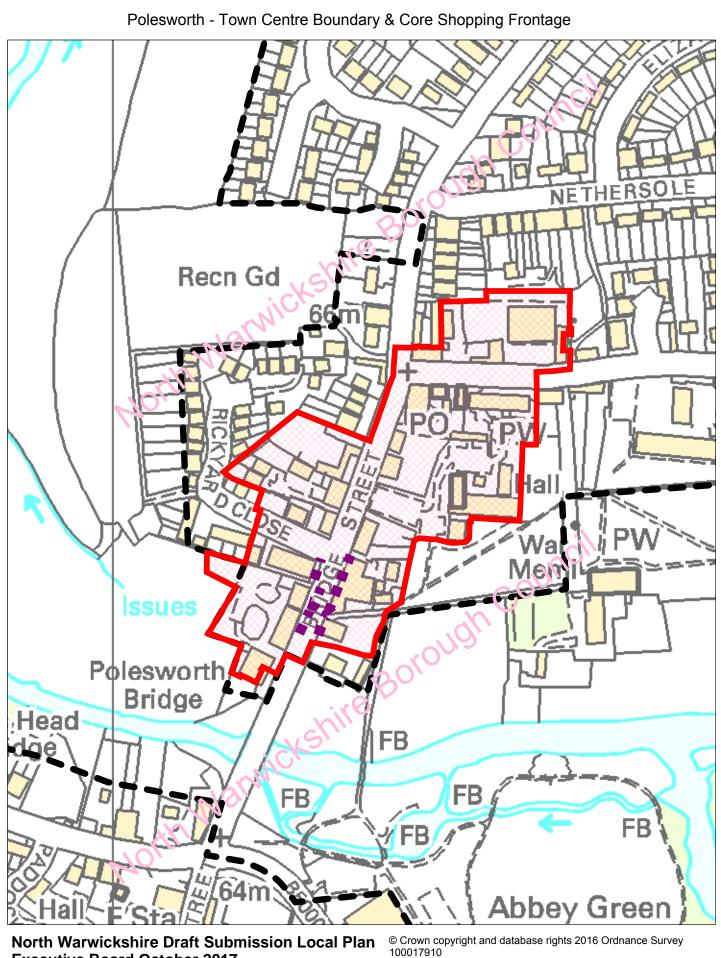


 $\ensuremath{\mathbb{C}}$  Crown copyright and database rights 2016 Ordnance Survey 100017910



Town Centre Boundary - solid line, Core Shopping Frontage - dotted line

North Warwickshire Borough Council Contraction Contractic Cont



**Executive Board October 2017** Site Proposals



Town Centre - solid line, Core Frontage - dotted line

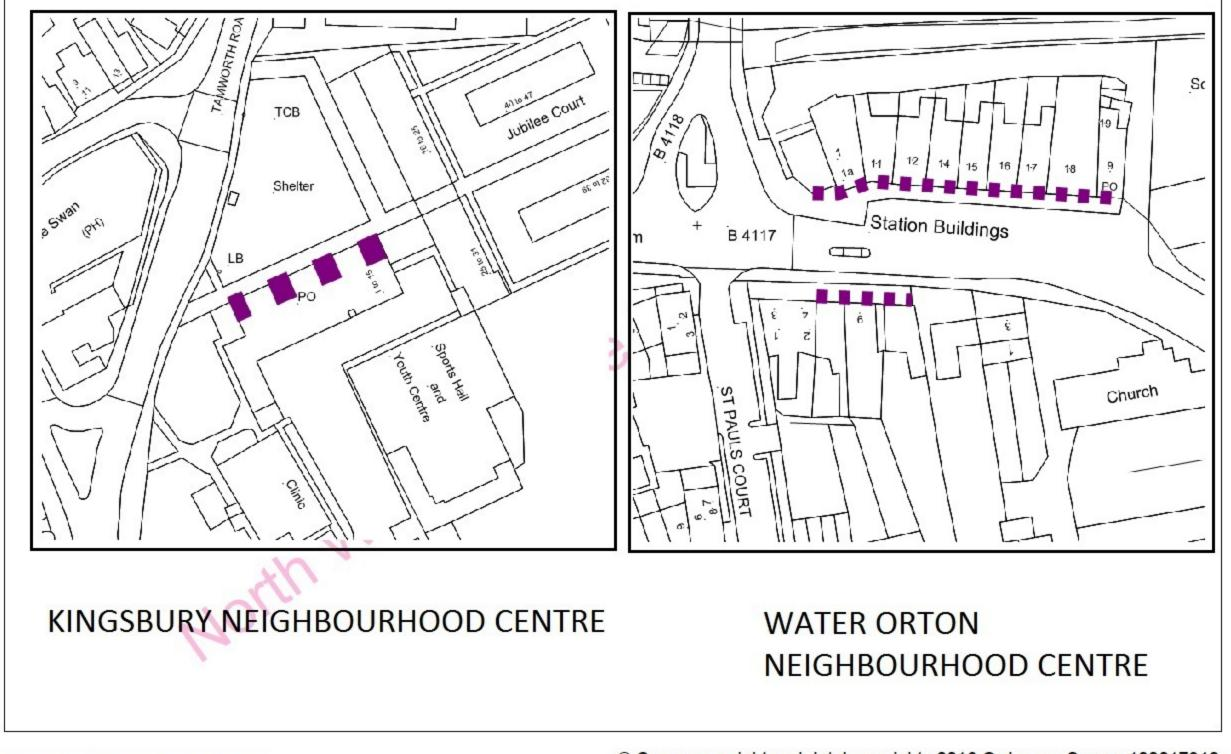


## Neighbourhood Centres



### DORDON NEIGHBOURHOOD CENTRE

# HARTSHILL/CHAPEL END NEIGHBOURHOOD CENTRE



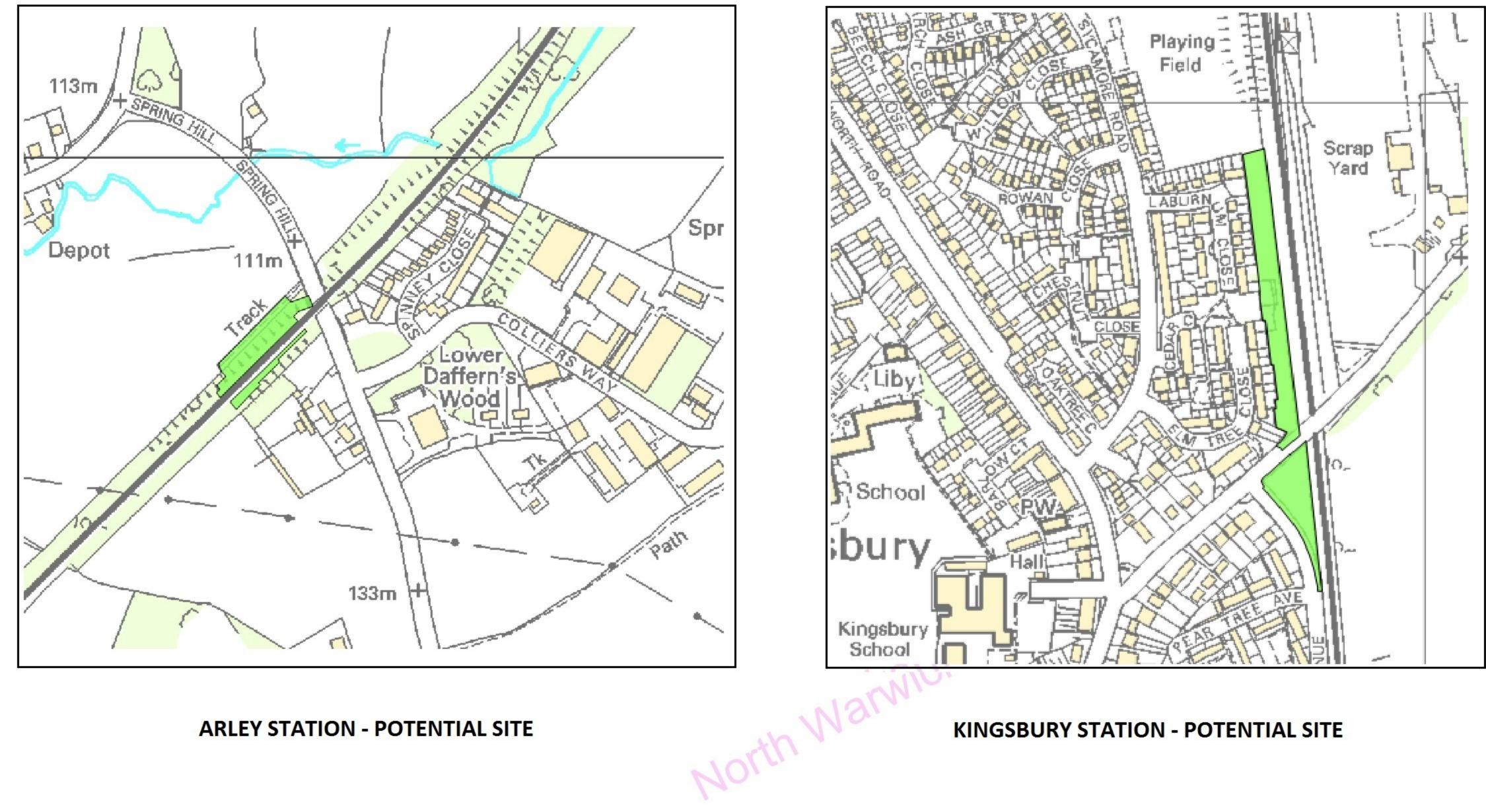
North Warwickshire Draft Submission Local Plan <sup>© Crown copyright and database rights 2016 Ordnance Survey 100017910</sup> Executive Board October 2017 Site Proposals







# SAFEGUARDED STATION SITES



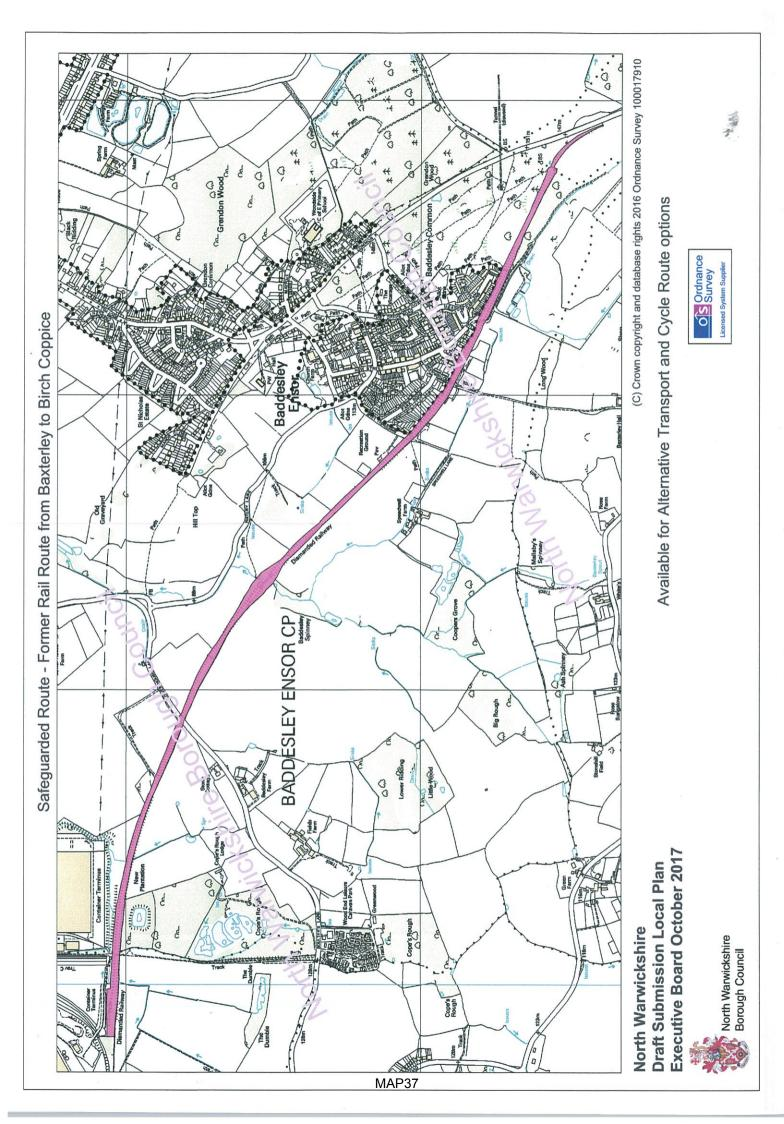
# North Warwickshire Draft Submission Local Plan **Executive Board October 2017** Site Proposals



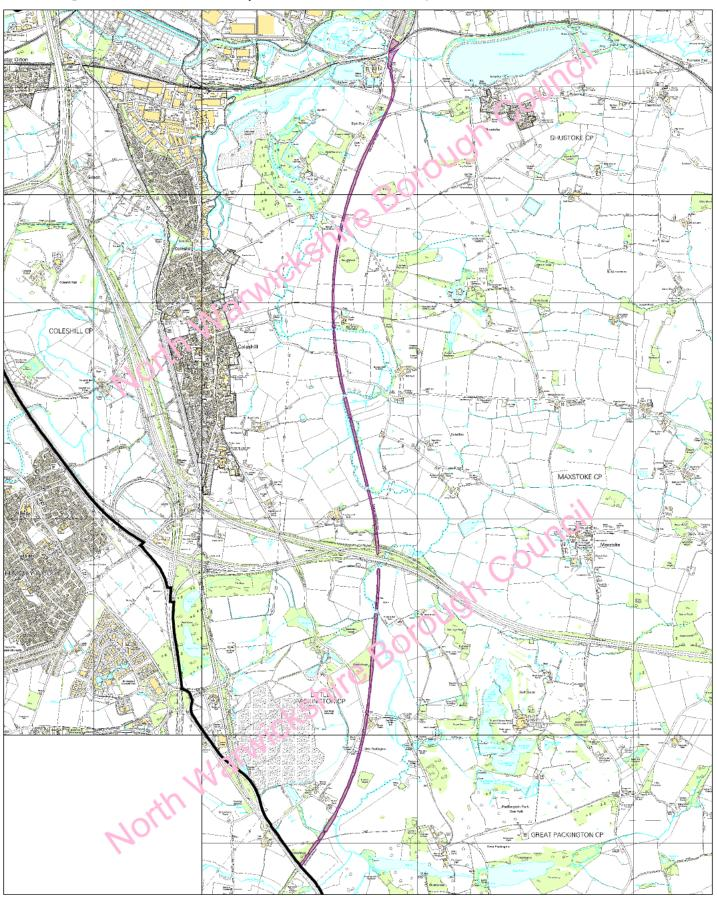
(C) Crown copyright and database rights 2016 Ordnance Survey 100017910







### Safeguarded Alternative Transport Route - Former Hampton in Arden to Whitacre Rail Route

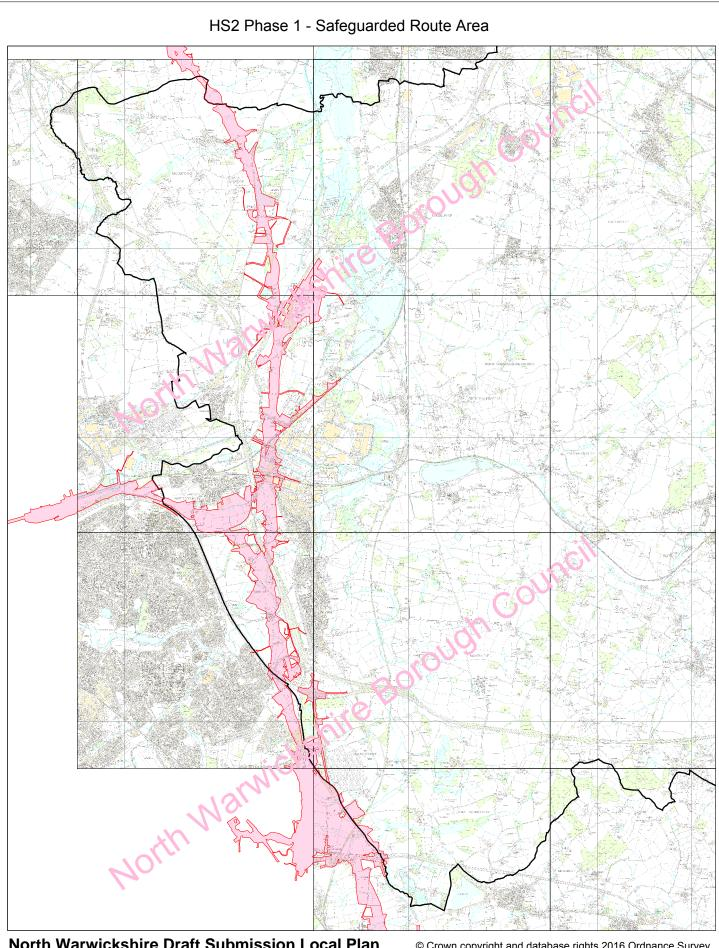


North Warwickshire New Local Plan 2016 Consultation Site Proposals © Crown copyright and database rights 2016 Ordnance Survey 100017910

### Alternative transport or Cycle Route option







 $\ensuremath{\textcircled{O}}$  Crown copyright and database rights 2016 Ordnance Survey 100017910



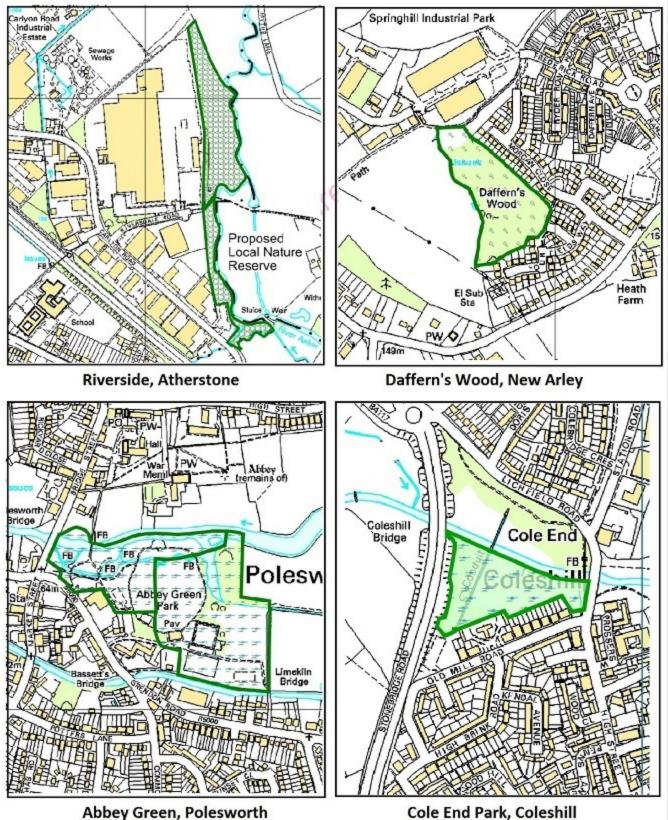
#### North Warwickshire Borough Council

#### Safeguarded Area subject to Plan Proposal





### Local Nature Reserves



Abbey Green, Polesworth

© Crown copyright and database rights 2016 Ordnance Survey 100017910

North Warwickshire Draft Submission Local Plan Executive Board October 2017



