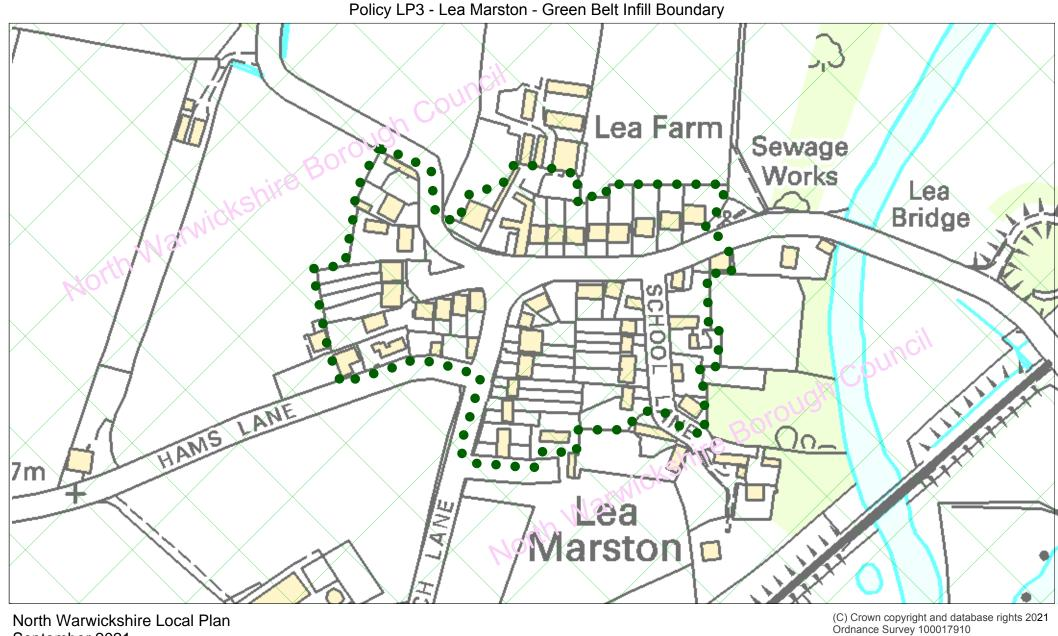
List of Maps (from Table of Contents)

30.Lea Marston_Green Belt Infill Boundary_ Site Proposals 2021	2
31. Middleton_Green Belt Infill Boundary_2021	3
32. Strategic Gap 2021	4
33. Kingsbury Water Park_Site Proposals 2021	5
34. Atherstone Town Centre Boundary 2021	6
35. Polesworth Town Centre Boundary 2021	7
36. Coleshill town centre boundary 2021	8
37. Neighbourhood Centres Landscape 2021	9
38. Safeguarded Station Site Arley 2021	10
39. Safeguarded station Site Kingsbury 2021	11
40. & 41. Policy LP26 Additional Station parking areas of search	12
1 - Atherstone Station-Additional Parking Areas of Search	12
2 - Coleshill Station - Additional Parking - Areas of Search	13
42.Safeguarded_Route_Former_Baxterley_to_Birch_Coppice_Site Proposals 2021	14
43. Safeguarded Route - Former Hampton in Arden to Whitacre Rail Route 2021	15
44. HS2 Phase 1 and 2b 2021	16
	 31. Middleton_Green Belt Infill Boundary_2021 32. Strategic Gap 2021 33. Kingsbury Water Park_Site Proposals 2021 34. Atherstone Town Centre Boundary 2021 35. Polesworth Town Centre Boundary 2021 36. Coleshill town centre boundary 2021 37. Neighbourhood Centres Landscape 2021 38. Safeguarded Station Site Arley 2021 39. Safeguarded station Site Kingsbury 2021 40. & 41. Policy LP26 Additional Station parking areas of search 1 - Atherstone Station-Additional Parking Areas of Search 2 - Coleshill Station - Additional Parking - Areas of Search 42.Safeguarded_Route_Former_Baxterley_to_Birch_Coppice_Site Proposals 2021 43. Safeguarded Route - Former Hampton in Arden to Whitacre Rail Route 2021



North Warwickshire Local Plan September 2021

LP3 - Lea Marston - Green Belt Infill Boundary Boundary

Green Belt shown hatched. Green Belt Infill boundary shown dotted green





Policy LP3 - Middleton - Green Belt Infill Boundary

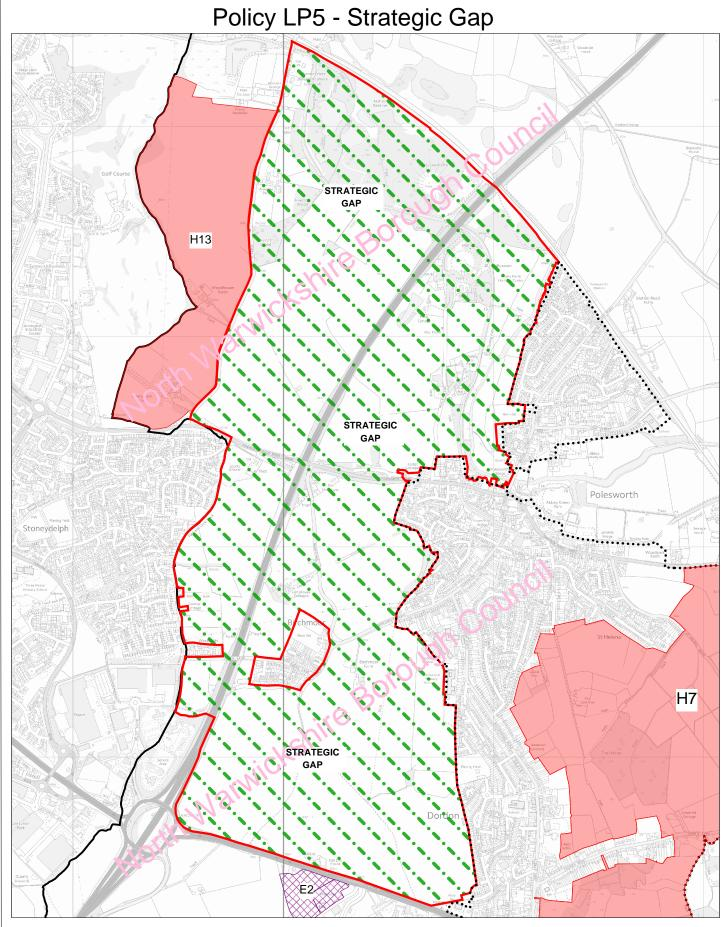


North Warwickshire Local Plan September 2021 LP3 - Middleton - Green Belt Infill Boundary

Green Belt shown hatched. Green Belt Infill boundary shown dotted green.







Date:02:09:21 Scale: 1:18000 North Warwickshire Local Plan September 2021 LP5 - Strategic Gap © Crown copyright and database rights 2021 Ordnance Survey 100017910

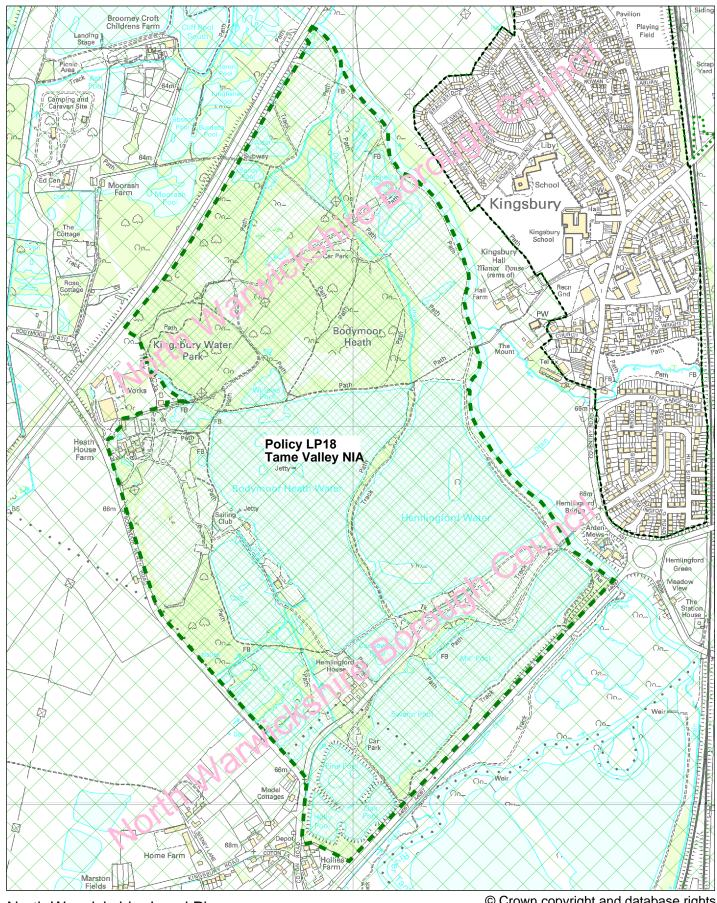




Strategic Gap
- shown green dash-dot, red boundary



Policy LP18 - Tame Valley Wetlands NIA including Kingsbury Water Park



North Warwickshire Local Plan September 2021 © Crown copyright and database rights 2021Ordnance Survey100017910

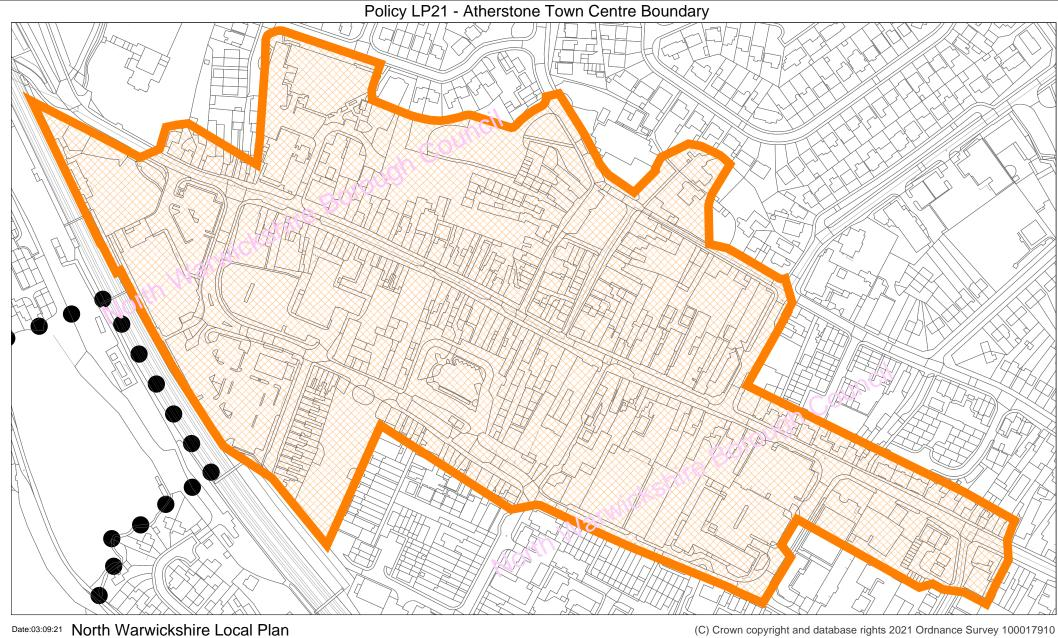
LP18 - Tame Valley Wetlands NIA including Kingsbury Water Park





Area outlined in green dash subject to Plan Policy LP18





Scale: 1:2750 North Warwickshire Local Plan
Scale: 1:2750 September 2021
LP21 - Town Centre Boundary

(C) Crown copyright and database rights 2021 Ordinance Survey 100017910

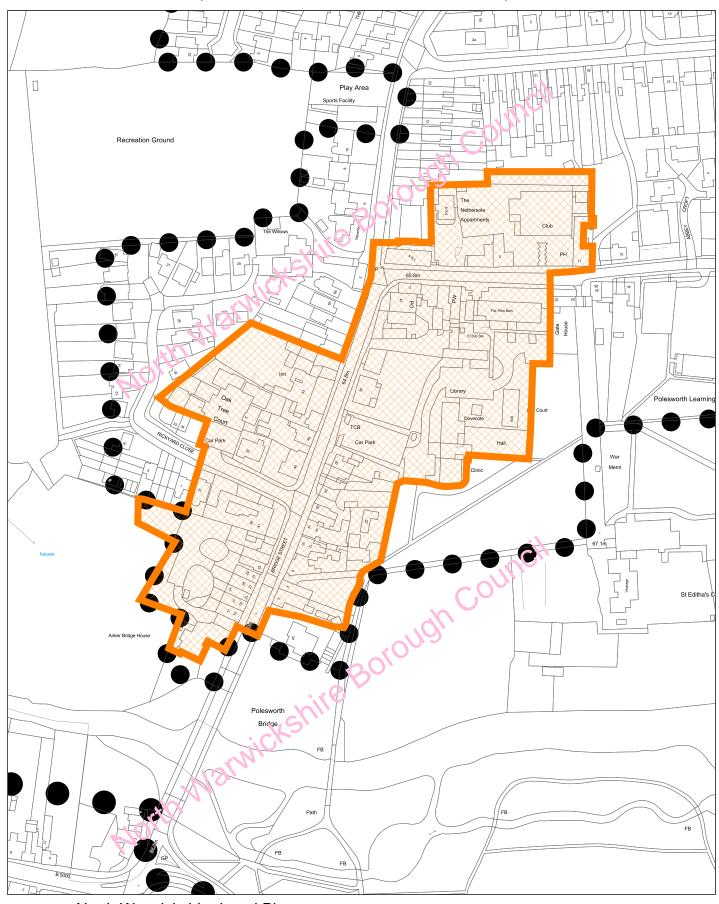




Town Centre Boundary



Policy LP21 - Polesworth Town Centre Boundary



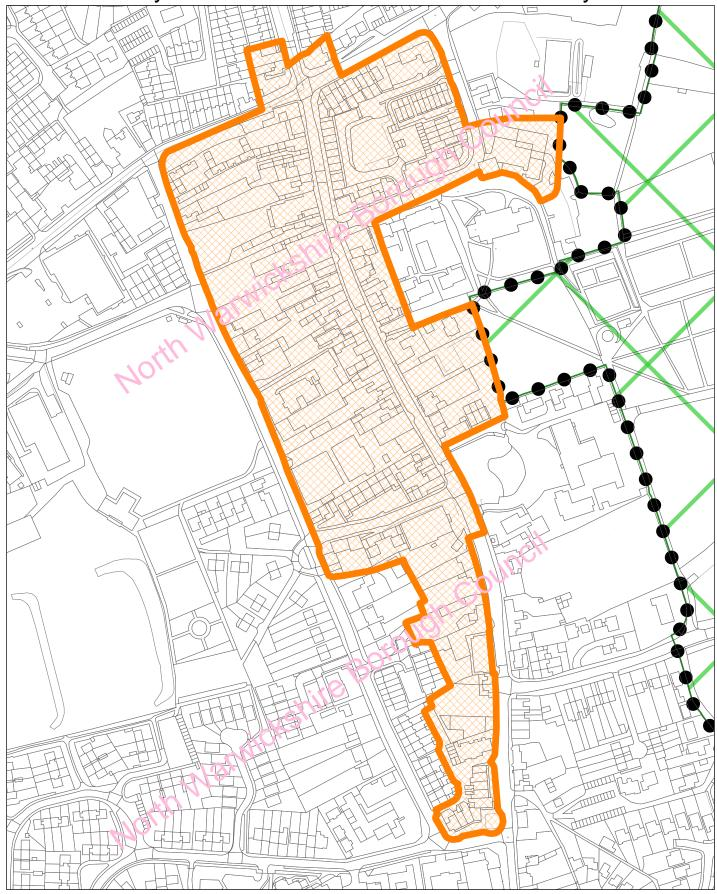
Date:03:09:21 Scale: 1:2000 North Warwickshire Local Plan September 2021 LP21 - Town Centre Boundary







Policy LP21 - Coleshill Town Centre Boundary



Date:03:09:21

North Warwickshire Local Plan September 2021 LP21 - Town Centre Boundary

© Crown copyright and database rights 2021 Ordnance Survey 100017910

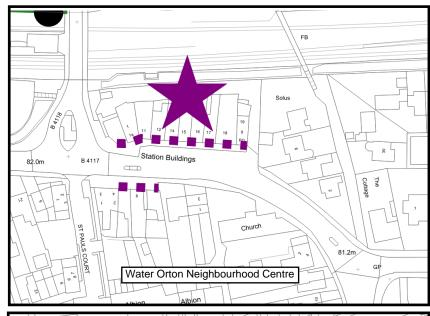




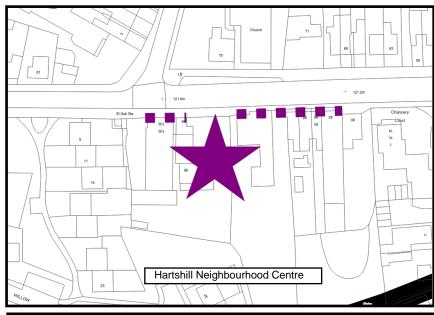
Town Centre Boundary

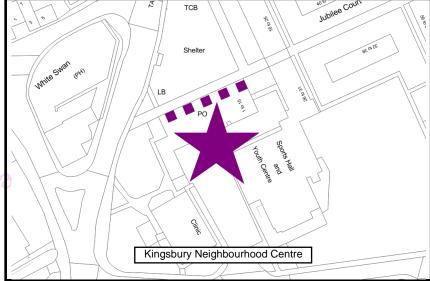


Policy LP21 - Neighbourhood Centres





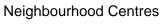




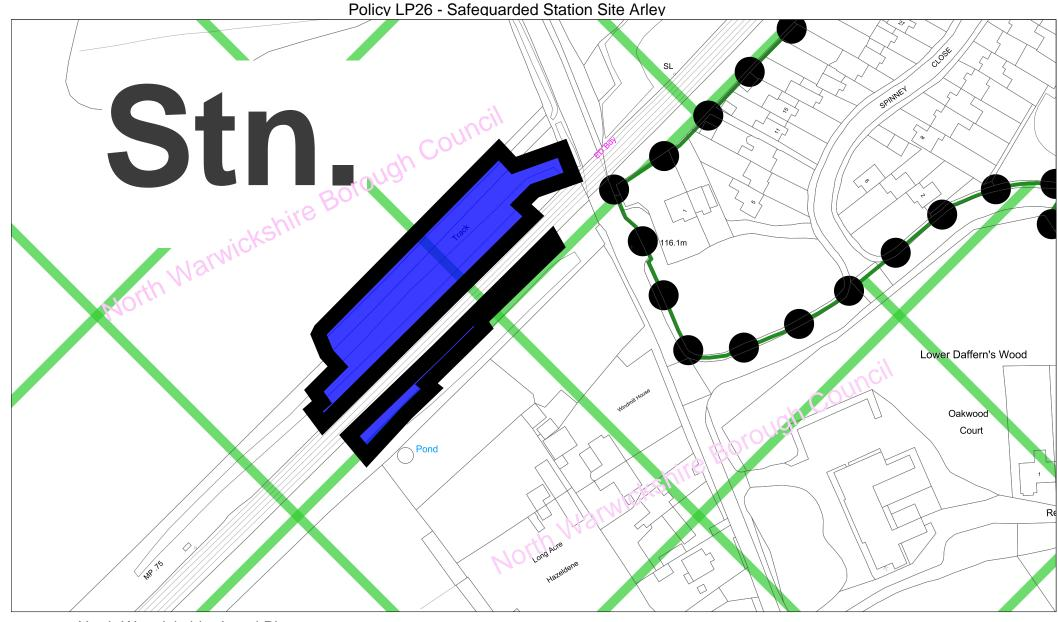
Date:03:09:21 North Warwickshire Local Plan September 2021 LP21 - Neighbourhood Centres

North Warwickshire Borough Council









Date:03:09:21 Scale: 1:1250 North Warwickshire Local Plan September 2021 LP26 - Safeguarded Station sites





Policy LP26 - Safeguarded Station Site Kingsbury

Date:03:09:21

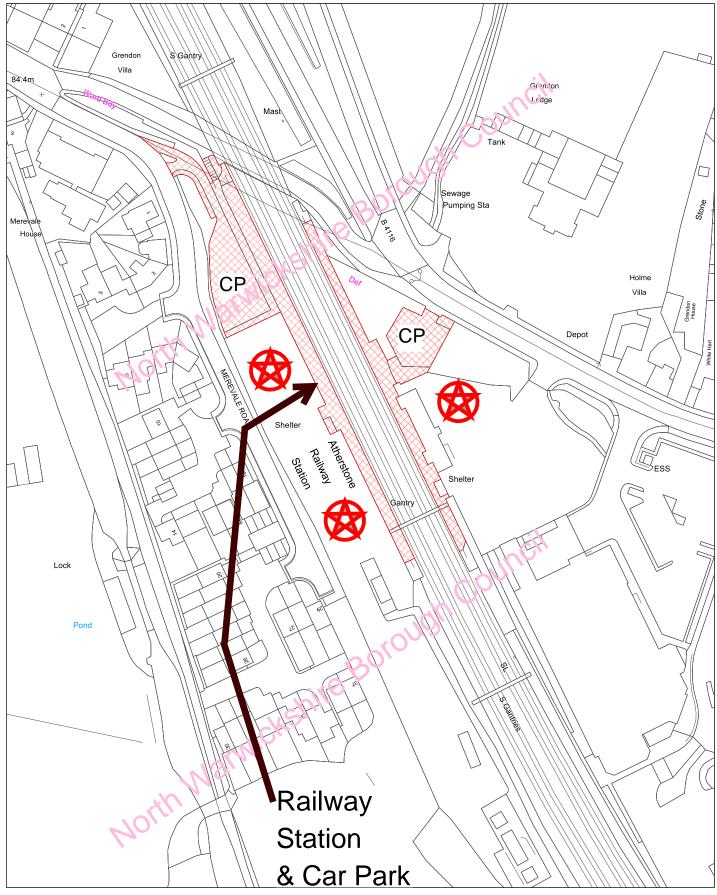
North Warwickshire Local Plan September 2021

LP26 - Safeguarded Station sites





Policy LP26 - Atherstone Station - Additional Parking Areas of Search



Date:20:01:21 Scale: 1:1250 North Warwickshire Local Plan September 2021

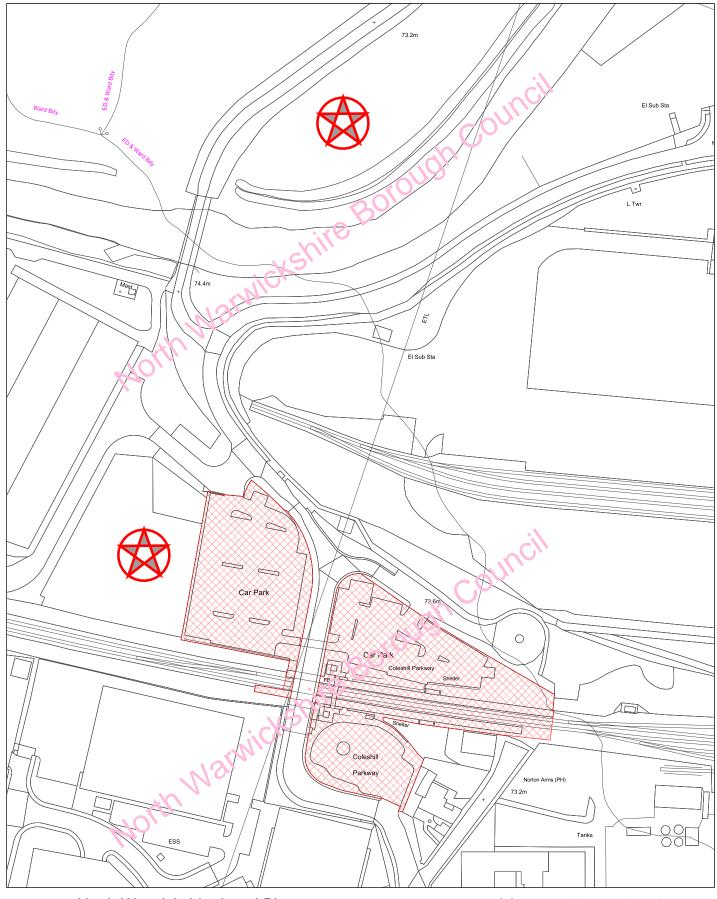
LP26 - Areas of search for additional station parking







Policy LP26 - Coleshill Station - Additional Parking - Areas of Search

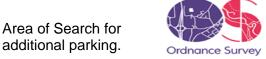


Date:20:01:21 Scale: 1:1750 North Warwickshire Local Plan September 2021

LP26 - Areas of search for additional station parking







Policy LP27 Railway Lines - Safeguarded Route - Former Rail Route from Baxterley to Birch Coppice



North Warwickshire Local Plan September 2021

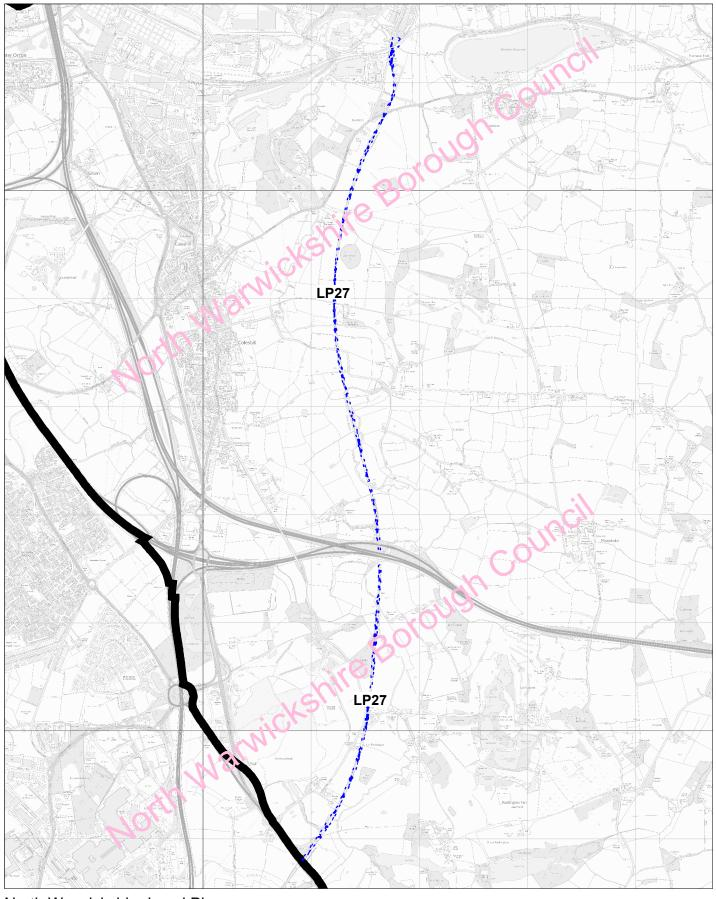
LP27 - Railway Lines - Safeguarded Route







Policy LP27 - Railway Lines - Safeguarded Route - Former Hampton in Arden to Whitacre Rail Route

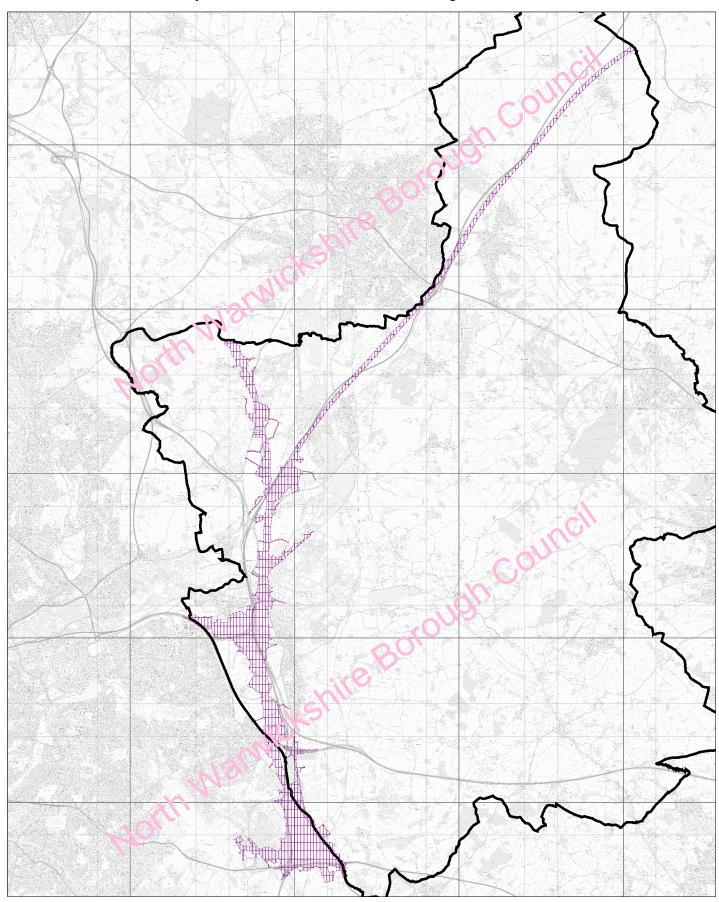


North Warwickshire Local Plan September 2021 LP27 - Railway Lines - Safeguarded Route





Policy LP27 - HS2 Phase 1 and 2b - Safeguarded Route Area



North Warwickshire Local Plan September 2021 LP27 - Railway Lines - HS2 Safed

LP27 - Railway Lines - HS2 Safeguarded Route



