To: The Deputy Leader and Members of the Planning and Development Board

> (Councillors Simpson, Reilly, Bell, Chambers, L Dirveiks, Hayfield, Henney, Jarvis, Jenns, Morson, Phillips, Smitten, Sweet, Symonds and A Wright)

For the information of other Members of the Council

This document can be made available in large print and electronic accessible formats if requested.

For general enquiries please contact David Harris, Democratic Services Manager, on 01827 719222 or via e-mail - <u>davidharris@northwarks.gov.uk</u>.

For enquiries about specific reports please contact the officer named in the reports

PLANNING AND DEVELOPMENT BOARD AGENDA

4 SEPTEMBER 2017

The Planning and Development Board will meet in The Council Chamber, The Council House, South Street, Atherstone, Warwickshire CV9 1DE on Monday 4 September 2017 at 6.30 pm.

AGENDA

- 1 **Evacuation Procedure**.
- 2 Apologies for Absence / Members away on official Council business.
- 3 Disclosable Pecuniary and Non-Pecuniary Interests

ITEMS FOR DISCUSSION AND DECISION (WHITE PAPERS)

4 **Planning Applications** – Report of the Head of Development Control.

Summary

Town and Country Planning Act 1990 – applications presented for determination

The Contact Officer for this report is Jeff Brown (719310).

5 **Tree Preservation Order, 57 Birmingham Road Whitacre Heath -**Report of the Head of Development Control.

Summary

The Board is asked to consider whether it wishes to make the Emergency Order here permanent.

The Contact Officer for this report is Jeff Brown (719310).

6 **Tree Preservation Order, Birchmoor Road Polesworth -** Report of the Head of Development Control.

Summary

The Board is asked to consider the receipt of a representation in respect of the making of the Emergency Order.

The Contact Officer for this report is Jeff Brown (719310).

JERRY HUTCHINSON Chief Executive

Agenda Item No 5

Planning and Development Board

4 September 2017

Report of the Head of Development Control

Tree Preservation Order 57 Birmingham Road Whitacre Heath

1 Summary

1.1 The Board is asked to consider whether it wishes to make the Emergency Order here permanent.

Recommendation to the Board

That the Order be confirmed as a permanent Order.

2 Background

. . .

2.1 Members will recall that this matter was brought to their attention at the June meeting. A copy of the report is attached at Appendix A. An Emergency Order had been made in respect of the tree at this address and the Board confirmed the making of that Order. A consultation period followed but there have been no representations received.

3 **Observations**

3.1 Members will know that the only criterion for making an Order refers to the importance of the trees in the interests of public amenity. This was considered at the time of making the Order and the single tree here is visible to the public at large. That situation has not altered and there have been no representations made.

4 **Report Implications**

4.1 Finance and Value for Money Implications

4.1.1 There is no cost in making the Order permanent. There are circumstances where compensation might be payable for refusal to undertake works to a protected tree.

4.2 Environment and Sustainability Implications

4.2.1 The protection of trees meets the objectives of the Development Plan and the Council's priorities in protecting the rural appearance and character of the Borough.

The Contact Officer for this report is Jeff Brown (719310).

Agenda Item No 9A

Planning and Development Board

12 June 2017

Report of the Head of Development Control Emergency Tree Preservation Order – 57 Birmingham Road, Nether Whitacre

1 Summary

1.1 This report seeks to bring Members up to date in respect of the making of a Tree Preservation Order at this address

en en la completa de parte de la propertie de la completa de la completa de la completa de la completa de la co

Recommendation to the Board

That the Board confirms action taken to make an Emergency Tree Preservation Order in respect of an oak tree at this address and that representations received are referred to the Board in due course when it comes to consider confirmation of the Order.

a Alleh Barrier Allehander ander ander

2 Background

- 2.1 Officers' attention was drawn to a dispute between neighbours concerning a large oak tree on the boundary between two properties in Birmingham Road, Whitacre Heath. Whilst in the ownership of number 57, it overhangs number 55 and branches have occasionally been removed.
- 2.2 The Council's Tree Officer visited the site and his assessment was that the large and mature specimen was worthy of an Order on the grounds of its public amenity value in the street scene even although it was in the rear garden. A copy of the assessment is at Appendix A.
- 2.3 As a consequence authority was sought and given for the making of an Emergency Order. This was dated 5 May 2017 see Appendix B. The opportunity for representations to be made now follows and those that are submitted will be referred to the Board in due course. At present the Board is asked to confirm the making of the Emergency Order.

3 **Report Implications**

3.1 Finance and Value for Money Implications

3.1.1 There are no implications in making the Order but Members will be aware that subsequent to confirmation of the Order, compensation may be applicable depending upon the outcome of decision relating to proposed works on a protected tree

3.2 Legal and Human Rights Implications

3.2.1 The owner and neighbour will be able to make representations on the Emergency Order and these will be considered when the Board takes a decision to confirm the Order or not.

3.3 Environment and Sustainability Implications

3.3.1 Tree Protection Order can be made where the trees are worthy of protection in the interests of public amenity.

The Contact Officer for this report is Jeff Brown (719310).

Local Government Act 1972 Section 100D, as substituted by the Local Government Act, 2000 Section 97

Background Paper No	Nature of Background Paper	Date

e en estre contractor estre a estre contractor establismento estre consegue estre consecutare en consector de la consecta de la consecta de establismento estre estre de la consecta de la consecta de estre est estre contractor estre consecta de la estre consecta de la c

(a) A second definition of the data is a state of the data state of the second s The second s The second s Second seco

and the second second

(

addresses to grave the end of the second second

9A/2

TREE EVALUATION METHOD FOR PRESERVATION ORDERS (TEMPO)

.

* ***

(

.

¥ :

SURVEY DATA SHEET & DECISION GUIDE

Date: 03/05/201	.	ANOREN,	VAILINS			
Tree details TPO Ref (if applicabl Owner (if known): H	e): ILS GOLDER	Tree/Group No Locati		Species: OAK		non i menul
L		na generalij	ACAK OF C	7 813-11-54/10-11	KONO, LUHUA	<u> </u>
	REFER T	O GUIDANCE	NOTE FOR ALL I	EFINITIONS		
Part J: Amenity assess		· .		·		
a) Condition & suital	olity lor IPO					
5) Good 3) Fair	Highly suital	ble	Score & Notes	(3) TREE OF 40	ooticeM, DI	NOIPOF CUITHIN CEINN.
) Poor	Suitable Unlikely to l	ie suitable	feunting Bo	OIES, MINIMA	- DEROWIC	> WITHIN CERN
)) Dead	Unsuitable			,		-
) Dving/dangerous#	Unsuitable					
Relates to existing context	and is intended to i	apply to severe irter	nediable defects only			
) Retention span (in	years) & suitab	ility forTPO				
	v suitable		Score & Notes	2) C.HANGE TO	GWIGN	YENT IN CLOSE
) 40-100 Very : }20-40 Suita	suitable ble		REDCHMITY	TECE ISN	J COLO	D. TREE
	uitable		SHOWS SHOW	S OF 4000 RE	GENETHN.	AT THIS
)<10* ปีสรบไ		Į	CARLY PORT	iou nf the Ge	and thus	N,
iticludes treet which are an	ariering on seas for					uffamely menuty - at .
) Relative public visil	ter qualit. bility & suitzbi	lity for TPO	ling those <u>clearly</u> out _s	roxing their context, I	or which are sign	greanir negating the
Relative public visil muider realistic potential for Very large trees with so Large trees, or medium Medium trees, or large Young, small, or medium Trees not visible to the	ter quality & suitabi in future visibility a some visibility, or p n trees clearly visi trees with limite m/large trees visi	lity for TPO ith changed land u rominent large to ble to the public d view only ble only with diff	se rees	roxing their context, t Highly suitable Suitable Suitable Barely suitable Probably unsuitable	Scor VISIB DUE STYL VISE	e & Notes Sfilm ROPO D SUNGROW EQ-DWEUMA EAZON NEWIPEL
) Relative public visil onearual of other trees of bet) Relative public visil onsider realistic potential fe) Very large trees, or medium) Very large trees, or medium) Medium trees, or large) Young, small, or medium) Trees not visible to the) Other factors) Other factors 	ter quair, bility & suitabi ar future visibility, or p trees dearly visi- trees with limite- m/large trees visi- public, regardless	lity for TPO ith changed lend u rominent large to ble to the public d view only ble only with diff of size	se rees iculty	Highly suitable Suitable Suitable Barely suitable	Scor VISIB DUE STYL VISE	e & Notes (3) IF ACM ROAD W SUMACOU EQ-DWALUMA.
 A clative public visil onsider realistic potential fe Very large trees with so Large trees, or medium Medium trees, or large Young, small, or medium Trees not visible to the Other factors 	ter quality bility & suitabi ar future visibility, or particular visibility, or particles dearly visi- trees with limiter m/large trees visi- public, regardless more points (mith n of arboricultural fu- trs of groups impo- nistoric, commen- od form, especial	lity for TPO ith changed lend u rominent large to ble to the public d view only ble only with diff of size o zero score) to qua extures, or vetera ortant for their co torative or habita by if rare or unust	te rees iculty liff: n trees placeion t importance	Highly suitable Suitable Suitable Barely suitable	Scor VISIBI DUE STYLI VISIBI REN REN REN REN REN REN REN	e & Notes US ALLIM ROAD DE SUMALUMA. EC-DWELLIMA. EAZOA NEMHELLI CAREDENS. DISPLANS A R GENUS.
 A control of other trees of bet in the public visit onsider realistic potential for the public visit onsider realistic potential for the potential for the potential for the potential for the potential of the potentiale	ter quality bility & suitabi ar future visibility, or prine visibility, or p i trees clearly visi trees with limite m/large trees visi public, regardless more points (mith n of arboricultural fu- rs of groups impo- nistoric, commen- od form, especial above additional r <u>essment</u>	lity for TPO ith changed lend u rominent large to ble to the public d view only ble only with diff of size o zero score) to qua eatures, or vetera ortant for their co torative or habita ly if rare or unust edeeming feature	te rees iculty liff: n trees placeion t importance	Highly suitable Suitable Barely suitable Probably unsuitable Score & Not NATURAC H	Scor VISIBI DUE STYLI VISIBI REN REN REN REN REN REN REN	e & Notes US ALLIM ROAD DE SUMALUMA. EC-DWELLIMA. EAZOA NEMHELLI CAREDENS. DISPLANS A R GENUS.
 A control of other trees of bet in the public visitions of the public visitions of the potential for the potential of the potential for the potential components of the principal component	ter quality bility & suitabi ar future visibility, u ome visibility, or p i trees clearly visi trees with limite m/large trees visi public, regardless more points (mith n of arboricultural fu- rs of groups impo- nistoric, commen- od form, especial above additional r <u>essment</u> more points to quali- te ce	lity for TPO ith changed lend u rominent large to ble to the public d view only ble only with diff of size o zero score) to qua eatures, or vetera ortant for their co torative or habita ly if rare or unust edeeming feature	se rees iculty liff n trees sheesion t importance ial is Score & No Sh/fDIVG /	Highly suitable Suitable Barely suitable Probably unsuitable Score & Not NATURAC H	SEON UNSIGN STYLI UNSIGN REAL REAL REAL REAL TO TREE TO TREE TO TREE IN COMPLAN	e & Notes 3) E FRAM ROAD E SUMERCON EO-DWELLIMA. EAZOM NENTHEL C GARDENS. DISPLAYS A REGENUS. C ANOLIS. C ANOLIS. C MOLIS. C
 A contrast of other trees of bet onsider realistic public visil onsider realistic potential fermion of the second of th	ter quality & suitabi ar future visibility, or p in trees clearly visi trees with limite m/large trees visi public, regardless more points (mith n of arboricultural fu- rs of groups impo- aistoric, commen- od form, especial above additional r <u>essment</u> more points to quali- te ce	lity for TPO ith changed lend u rominent large to ble to the public d view only ble only with diff of size o zero score) to qua eatures, or vetera ortant for their co torative or habita ly if rare or unust edeeming feature	se rees iculty liff n trees sheesion t importance ial is Score & No Sh/fDIVG /	Highly suitable Suitable Suitable Barely suitable Probably unsuitable Score & Not NATURAL H VORY MIN <u>PERSENEN</u>	SEON UNSIGN STYLI UNSIGN REAL REAL REAL REAL TO TREE TO TREE TO TREE IN COMPLAN	e & Notes 3) E FRAM ROAD E SUMERCON EO-DWELLIMA. EAZOM NENTHEL C GARDENS. DISPLAYS A REGENUS. C ANOLIS. C ANOLIS. C MOLIS. C

.



Town and Country Planning Act 1990

North Warwickshire Borough Council (57 Birmingham Road, Whitacre Heath) Tree Preservation Order, 2017

The North Warwickshire Borough Council, in exercise of the powers conferred on them by section 198 of the Town and Country Planning Act 1990 make the following Order---

Citation

1. This Order may be cited as the North Warwickshire Borough Council (57 Birmingham Road, Whitacre Heath) Tree Preservation Order, 2017.

Interpretation

2.-(1) In this Order "the authority" means the North Warwickshire Borough Council.

(2) In this Order any reference to a numbered section is a reference to the section so numbered in the Town and Country Planning Act 1990 and any reference to a numbered regulation is a reference to the regulation so numbered in the Town and Country Planning (Tree Preservation)(England) Regulations 2011. Effect

3.-(1) Subject to article 4, this Order takes effect provisionally on the date on which it is made.

(2) Without prejudice to subsection (7) of section 198 (power to make tree preservation orders) or subsection
(1) of section 200 (tree preservation orders: Forestry Commissioners) and, subject to the exceptions in regulation
14, no person shall—

(a)cut down, top, lop, uproot, wilfully damage, or wilfully destroy; or

(b)cause or permit the cutting down, topping, lopping, wilful damage or wilful destruction of,

any tree specified in the Schedule to this Order except with the written consent of the authority in accordance with regulations 16 and 17, or of the Secretary of State in accordance with regulation 23, and, where such consent is given subject to conditions, in accordance with those conditions.

Application to trees to be planted pursuant to a condition

4. In relation to any tree identified in the first column of the Schedule by the letter "C", being a tree to be planted pursuant to a condition imposed under paragraph (a) of section 197 (planning permission to include appropriate provision for preservation and planting of trees), this Order takes effect as from the time when the tree is planted.

Dated this 5th day of May 2017

The Common Seal of the North Warwickshire Borough Council was affixed to this deed in the presence of -

The Designated Officer Signed on behalf of the North Warwickshire Borough Council

CONFIRMATION OF ORDER

This Order was confirmed by the North Warwickshire Borough Council without modification on the day of OR

This Order was confirmed by the North Warwickshire Borough Council, subject to the modifications indicated by , on the day of

The Designated Officer Signed on behalf of the North Warwickshire Borough Council

DECISION NOT TO CONFIRM ORDER

A decision not to confirm this Order was taken by North Warwickshire Borough Council on the day of

The Designated Officer

Signed on behalf of the North Warwickshire Borough Council

VARIATION OF ORDER

This Order was varied by the North Warwickshire Borough Council on the day of by a variation order under the reference number a copy of which is attached

The Designated Officer Signed on behalf of the North Warwickshire Borough Council

REVOCATION OF ORDER

This Order was revoked by the North Warwickshire Borough Council on the day of

The Designated Officer Signed on behalf of the North Warwickshire Borough Council

Schedule 1, Specification of trees

. + *

.

C

(

the income we can see and real incohestive second rate

ويربع والتربي والمحاور المحاو

Trees specified individually

c .

ş

(encircled in black on the map)

Reference on map	Description	Situation	
Τ1	Oak	Located in the rear garden of 57 Birmingham Road, close to the boundary with 55 Birmingham Road, as indicated on the attach map.	
Trees specified by re	ference to an area	····	
(within a dotted black	ine on the map)		. :
Reference on map	Description	Situation	
NONE			
Groups of trees			
(within a broken black	line on the map)		
Reference on map	Description (including number of trees of each species in the group)	Situation	
NONE		· · · · · · · · · · · · · · · · · · ·	
Woodlands			
(within a continuous bl	ack line on the map)		
Reference on map	Description	Siluation	
NONE		······································	· .
		.:	





Ç

(

Agenda Item No 6

Planning and Development Board

4 September 2017

Report of the Head of Development Control

Tree Preservation Order Birchmoor Road Polesworth

1 Summary

1.1 The Board is asked to consider the receipt of a representation in respect of the making of the Emergency Order.

Recommendation to the Board

That having considered the representation received, the Order be made permanent.

2 Background

. . .

. . .

2.1 Members will recall that this matter was brought to their attention at the May meeting. A copy of the report is attached at Appendix A. An Emergency Order had been made for trees along the Birchmoor Road in Polesworth and the Board confirmed the making of that Order. As a consequence of the ensuing consultation period, one representation has been received and Members are now asked to consider this in their assessment as to whether the Order should be made permanent or not.

3 **The Representation**

3.1 This is from the owner of the land and it is copied at Appendix B.

4 **Observations**

- 4.1 In respect of the matters raised in the letter then Members will be aware that an Order does not prevent good management of trees. All it means is that an application has to be made for prospective works and in normal circumstances that work is not usually denied. The Council's tree officer would be involved in making that assessment. Also the prospect of a fence is not prevented – either a planning application will be needed or not regardless of the Order. The Order would become a material consideration if one is needed, but it does not in itself "stop all work" on the site. The owner would be best to speak to officers.
- 4.2 Similarly with future proposals for the site, the Order would not prevent a planning application coming forward, but it would be a consideration which the Council would have to give weight to along with all other considerations.

4.3 The owner's concerns about "future potential re-sale" etc. are not considerations that should be given weight here. Members know that the only criterion for making an Order refers to the importance of the trees in the interests of public amenity. Here they are on the edge of the settlement on a road leading into Polesworth and thus are highly visible. They have high amenity value which was the reason behind the making of the Emergency Order.

5 **Report Implications**

5.1 **Finance and Value for Money Implications**

5.1.1 There is no cost in making the Order permanent. There are circumstances where compensation might be payable for refusal to undertake works to a protected tree.

5.2 Environment and Sustainability Implications

5.2.1 The protection of trees meets the objectives of the Development Plan and the Council's priorities in protecting the rural appearance and character of the Borough.

The Contact Officer for this report is Jeff Brown (719310).

Agenda Item No 9

Planning and Development Board

15 May 2017

Report of the Head of Development Control

Tree Preservation Order Birchmoor Road, Polesworth

1 Summary

.

- an an an tha said an Araba an Araba
- 1.1 This report seeks confirmation from the Board of actions taken to make an Emergency Tree Preservation Order at this address.

Recommendation to the Board

That the action taken by the Assistant Chief Executive and Solicitor to the Council, in consultation with the Chairman of the Board, to make an Emergency Tree Preservation Order in respect of trees at this address as outlined in this report be confirmed and that subsequent representations received be reported to the Board in due course.

2 Background

- 2.1 Attention was drawn to works being undertaken in respect of trees being removed from the north side of the Birchmoor Road in Polesworth. Officers established that the line of trees involved was not in the ownership of the Warwickshire County Council but that it was in private ownership. The trees were inspected and the name of the owner was established. Work ceased but there was an indication given that it would continue quite soon. As a consequence an assessment was made as to whether the trees should be the subject of an Emergency Order. Members are aware that such an Order should only be made when it is "expedient in the interests of amenity to make provision for the preservation of trees or woodlands in their area".
- 2.2 The trees here provide a frontage alongside the northern edge of the Birchmoor Road close to the built up area of Polesworth. The remaining trees are a mix of oak, damson and ash with a predominance of lime trees. The Tree Officer's assessment is that they are in good health and that they score highly on the standard methodology used in these cases. The trees are clearly "under threat". They provide an important amenity role on the edge of the built-up area of Polesworth marking a transition from the open countryside around. They are visible to the general public both to residents and to passing drivers.

2.3 In these circumstances the view was taken that the criteria for making an Order were met and thus the Chairman's agreement was sought for the making of an Emergency Order given the immediate threat of further felling. That agreement was forthcoming and the Order was made on the 27th April. Site Notices have been displayed and the owner notified by recorded delivery.

, *'

- 2.4 The owner will have until 8 June 2017 to make any representations. Following this date Members will be asked to consider whether or not the Order should be made permanent, and part of that consideration will be taking into account all representations received. A copy of the Order Plan is attached at Appendix A with a copy of the Assessment at Appendix B.
- 3 Report Implications

3.1 Financial and Value for Money Implications

3.1.1 There is no additional cost in making the Order. Members will be aware that in certain circumstances compensation may be payable in respect of subsequent decisions that are taken on applications for works to protected trees.

3.2 Legal and Human Rights Implications

- 3.2.1 The owner of the land is able to respond to the making of the Emergency Order and these will be considered as part of the assessment as to whether to make the Order permanent or not.
- 3.3 Sustainability and Environmental Implications
- 3.3.1 The protection of trees is enabled through legislation and accords with the Council's priorities of retaining and protecting the Borough's rural heritage.
 - 그를 물고 말을 알 봐야 할 것 같은 것 같다. 문자가 물고 가다
 - The Contact Officer for this report is Jeff Brown (719310).

Local Government Act 1972 Section 100D, as substituted by the Local Government Act, 2000 Section 97

Background Paper No	Author	Nature of Background Paper	Date
	legie Valorene Biobiobileur (n. e. e. e. e.	•	
		en e	· · · · ·

化化合物 化化合物 化合物 化合物 法保持法律 化氨基氨基 化合物原本 医鼻周炎 网络小子属新花花 化合物合物 医结核的 化分子子 化分子子 化异子素 化化合物



Town and Country Planning Act 1990

North Warwickshire Borough Council (Birchmoor Road, Polesworth) Tree Preservation Order, 2017

The North Warwickshire Borough Council. in exercise of the powers conferred on them by section 198 of the Town and Country Planning Act 1990 make the following Order-

Citation

1. This Order may be cited as the North Warwickshire Borough Council (Birchmoor Road, Polesworth) Tree Preservation Order, 2017.

Interpretation

2.--(1) In this Order "the authority" means the North Warwickshire Borough Council.

(2) In this Order any reference to a numbered section is a reference to the section so numbered in the Town and Country Planning Act 1990 and any reference to a numbered regulation is a reference to the regulation so numbered in the Town and Country Planning (Tree Preservation)(England) Regulations 2011. Effect

3.---(1) Subject to article 4, this Order takes effect provisionally on the date on which it is made.

(2) Without prejudice to subsection (7) of section 198 (power to make tree preservation orders) or subsection
(1) of section 200 (tree preservation orders: Forestry Commissioners) and, subject to the exceptions in regulation
14, no person shall—

(a)cut down, top, lop, uproot, wilfully damage, or wilfully destroy; or

(b)cause or permit the cutting down, topping, lopping, wilful damage or wilful destruction of,

any tree specified in the Schedule to this Order except with the written consent of the authority in accordance with regulations 16 and 17, or of the Secretary of State in accordance with regulation 23, and, where such consent is given subject to conditions, in accordance with those conditions.

Application to trees to be planted pursuant to a condition

4. In relation to any tree identified in the first column of the Schedule by the letter "C", being a tree to be planted pursuant to a condition imposed under paragraph (a) of section 197 (planning permission to include appropriate provision for preservation and planting of trees), this Order takes effect as from the time when the tree is planted.

Dated this 27th day of April 2017

The Common Seal of the North Warwickshire Borough Council was affixed to this deed in the presence of -

The Designated Officer Signed on behalf-ef-the North Warwickshire Borough Council

CONFIRMATION OF ORDER

5421

This Order was confirmed by the North Warwickshire Borough Council without modification on the day of OR

This Order was confirmed by the North Warwickshire Borough Council, subject to the modifications indicated by . on the day of

The Designated Officer Signed on behalf of the North Warwickshire Borough Council

DECISION NOT TO CONFIRM ORDER

A decision not to confirm this Order was taken by North Warwickshire Borough Council on the day of

The Designated Officer Signed on behalf of the North Warwickshire Borough Council

ighted off behalf of the Norsh Wei workshire borough obsholl

VARIATION OF ORDER

This Order was varied by the North Warwickshire Borough Council on the day of by a variation order under the reference number a copy of which is attached

ana shekara ta ta s

The Designated Officer

Signed on behalf of the North Warwickshire Borough Council

REVOCATION OF ORDER

This Order was revoked by the North Warwickshire Borough Council on the day of

The Designated Officer Signed on behalf of the North Warwickshire Borough Council

Schedule 1, Specification of trees

.....

.

Trees specified individually

.

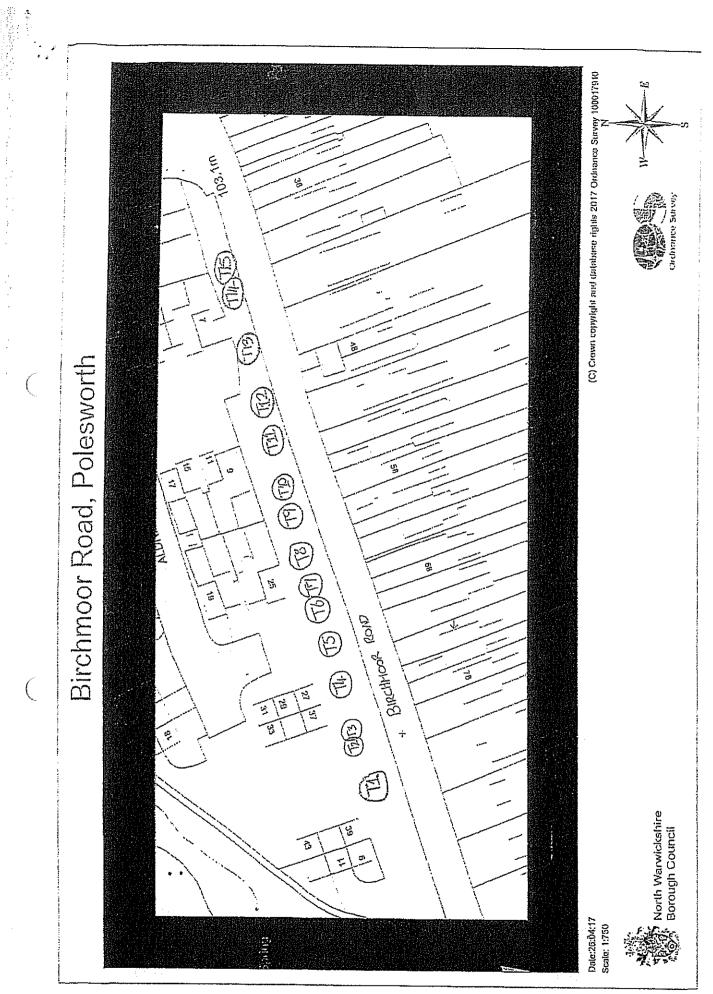
(encircled in black on the map)

Reference on map	Description	Situation
Τ1	0ak	All the trees T1 to T15 are located on lend
T2 end T3	45/1	adjacent to the highway known as Birchmoor Road, Polesworth as indicated on the attached map.
T4, T5, T6, T7, T8, T9, T10, T11, T12 T13, T14	Lime (74 to 714 inclusive)	
T15	Damson	
Trees specified by ref	erence to an area	
(within a dotted black lin	ne on the map)	
Reference on map	Description	Silustion
NONE		
Groups of trees		
(within a broken black li	ne on the map)	
Reference on mep	Description (including number of trees of each species in the group)	Situation
NONE		
Woodlands		
(within a continuous bla	ck line on the map)	
Reference on map	Description	Siluation


NONE

.

(



2



TREE EVALUATION METHOD FOR PRESERVATION ORDERS (TEMPO)

(

(

ي تو نو ور

r						
Date: 24	-104/201	7 Surveyor: ANDREA	I WATEINS.			
Tree deta TPO Ref (Owner (if	if applicable):	1	No: cation: BIRCHMOR	Species: OAK	- CIME	78 1AB
		REFER TO GUIDANC		/		
			LENGILIOR ALL DI	CLUAL HONS		
	nity assessm					
	n & suitabili	ity for i PO				
(j)Good		Highly suitable				
3) Fair		Suitable	Score & Notes(GOOD CONDITIO	Jeger wents		
1) Poor		Unlikely to be suitable	4000 0000110	N OFCUMUIO	,	
0) Dead		Unsuitable				
0) Dying/dang	zerous*	Unsuitzble				
* Relates to esis	ting context and	d is intended to apply to serve h	stemediable defects only			
b) Retention	i sijan (in ve	ars) & suitability for TPC)			
				<u>.</u>	*	
5) 100÷	Highly s		Score & Note	<i>9</i>		
+) +0-100 (2) 20-40	Very suit Suitable		POTENTIAL ROOT	T COMPACTO,	NOTED I	NETATUE
1) 10-20	just suit		COCATION OF 7	HE TREES MY	7 455	AC IO THE
0) <10#	Unsuitat				 ADDEART 	य पद्मात्यह
		sting or near future nuisance, in				
c) Relative p Consider scalistic	ublic visibil: pocatal for fi	ity & suitability for TPO acore visibility with chonged lan	nd use	•	•	
c) Relative p Consider sealistic 5) Very large tr J Large trees, 3) Medium tree 2) Young, small	ublic visibil potential for fi ces with some or medium tr es, or large tree , or medium/	ity & suitability for TPO	nd we trees I lic I difficulty. I	Highly suitable Suitable Suitable Barely suitable Probably unsuitabl	sco HIG Pas	
c) Relative p Consider sealistic 5) Very large tr 5) Large trees, 3) Medium tree 2) Young, small 1) Trees not vis d) Other fact Trees must have a	ublic visibil: potential for fi ees with some or medium tr es, or large tre , or medium/ tible to the pul- cors	quant ity & suitability for TPO neare visibility, or prominent larg wes clearly visible to the pub ess with limited view only large trees visible only with blic, regardless of size re points (with no zero score) to	nd we ie trees i lie i difficulty i qualifi	Highly suitable Suitable Suitable Barely suitable	sco HIG Pas	re & Notes (J. HL4 UISIBLE
c) Relative p Consider sealistic 5) Very large tr 5) Large trees, 3) Medium tree 2) Young, small 1) Trees not vis d) Other fact Trees must have a 5) Principal con	ublic visibil: potential for fi ees with some or medium tr es, or large tre , or medium/ tible to the pul cors corrs corrs corrs of non mponents of n	quantr ity & suitability for TPO iture visibility, or prominent larg ves clearly visible to the pub ves with limited view only large trees visible only with blic, regardless of size re points (with no zero score) to rboricultural features, or vet	nd we trees 1 lie 2 difficulty 1 qualifi teran trees	Highly suitable Suitable Suitable Barely suitable Probably unsuitabl	sco HIG fas	re & Notes (J HL4 UISIBLE Ma-11nLB ,
c) Relative p Consider sealistic 5) Very large tr 1) Large trees, 3) Medium tree 2) Young, small 1) Trees not vis d) Other fact Trees must have a 5) Principal con 4) Tree groups,	ublic visibil: parential for fi ees with some or medium tr es, or large tre , or nedium/ tible to the pul- cors corved 7 or mon mponents of a or members of	quantr ity & suitability for TPO invere visibility, or prominent larg vess clearly visible to the pub- ess with limited view only large trees visible only with blic, regardless of size re points (with no zero score) to report (with no zero score) to rooricultural features, or vet of groups important for their	nd we te trees 1 lie 2 difficulty 1 qualifficulty 1 function 1 teran trees r cohesion	Highly suitable Suitable Suitable Barely suitable Probably unsuitabl Score & Not	c sco filla fas c c	re & Nores (ff HL4 UISIBLE Ma-NNLB, 1P FORMS th
c) Relative p Consider sealistic 5) Very large tr 1) Large trees, 3) Medium tree 2) Young, small 1) Trees not vis d) Other fact Trees must have a 5) Principal con 1) Tree groups, 3) Trees with id	ublic visibil: parential for fi ees with some or medium tr es, or large tre , or nedium/ tible to the pul- cors corved 7 or mon mponents of a or members of lentifiable hist	quart ity & suitability for TPO have visibility, or prominent larg existibility, or prominent larg eas clearly visible to the pub eas with limited view only large trees visible only with blic, regardless of size re points (with no zero score) to rboricultural features, or vet of groups important for their port, commemorative or had	nd we te trees 1 lic 2 difficulty 1 qualific teran trees r cohesion pirat importance	Highly suitable Suitable Suitable Barely suitable Probably unsuitabl Score & Not	sco HIG POS c	re & Nores (4 HL9 UISIBLE Manin23, IP FORMS to UNDES A
c) Relative p Consider sealistic 5) Very large tr 2) Large trees, 3) Medium tree 2) Young, small 1) Trees not vis d) Other fact Trees must have a 5) Principal con f) Tree groups, 3) Trees with id 2) Trees of part	ublic visibil: parential for fi ees with some or medium tr es, or large tre , or medium/ tible to the pul- cors correct 7 or mon mponents of a or members of lentifiable hist icularly good	quary ity & suitability for TPO invere visibility, or prominent larg easibility, or prominent larg rees clearly visible to the pub ess with limited view only 'large trees visible only with blic, regardless of size re points (with no zero score) to rboricultural features, or vet of groups important for their port, commemorative or had form, especially if rare or un	nd we te trees 1 lie 2 difficulty 1 qualifi teran trees r cohesion bitat importance nusual	Highly suitable Suitable Suitable Barely suitable Probably unsuitabl TREE UNE NATURAL AN	sco HIG POS c THAT PRO WIGHE COL	re & Nores (4 HL9 UISIBLE Manin23, IP FORMS to UNDES A
c) Relative p Consider sealistic 5) Very large tr 2) Large trees, 3) Medium tree 2) Young, small 1) Trees not vis d) Other fact Trees must have o 5) Principal con 1) Trees with id 2) Trees with id 2) Trees with id 2) Trees with no Part 2: Exped	ublic visibil: potential for fi ees with some or medium tr es, or large tre , or medium/ tible to the pul- cors carved 7 or mon ponents of a or members of lentifiable hist icularly good one of the abo	quarty ity & suitability for TPO have visibility, or prominent larg rees clearly visible to the pub res with limited view only large trees visible only with blic, regardless of size <i>te points (with no zero score) to</i> arboricultural features, or vet of groups important for their port, commemorative or hab form, especially if rare or un we additional redeeming feat	nd we te trees 1 lie 2 difficulty 1 qualifi teran trees r cohesion bitat importance nusual	Highly suitable Suitable Suitable Barely suitable Probably unsuitabl Score & Not	sco HIG POS c THAT PRO WIGHE COL	re & Nores (ff HL4 UISIBLE Ma-NNLB, 1P FORMS th
c) Relative p Consider sealistic 5) Very large tr 2) Large trees, 3) Medium tree 2) Young, small 1) Trees not vis d) Other fact Trees not vis d) Other fact Tree groups, 3) Trees with id 2) Trees with id 2) Trees with id 2) Trees with a 2) Trees with not	ublic visibil: potential for fi ees with some or medium tr es, or large tre , or medium/ ible to the pul- cors rerued 7 or mon mponents of a or members of lentifiable hist icularly good one of the zbo	quary ity & suitability for TPO have visibility, or prominent larg rees clearly visible to the pub ress with limited view only large trees visible only with blic, regardless of size re points (with no zero score) to rboricultural features, or vet of groups important for their poric, commemorative or hat form, especially if rare or un we additional redeeming feat	nd we te trees 1 lic 2 difficulty 1 qualifi- teran trees r cohesion oftat importance nusual tures	Highly suitable Suitable Suitable Barely suitable Probably unsuitabl TREE UNE NATILIZAL AN LOCATION	c HIGH FOS C C THAT PRO WELFE COEL	re & Nores (4 HL9 UISIBLE Manin 28, UP FORMS to UNDES A UDDE IN THIS
c) Relative p Consider sealistic 5) Very large tr 2) Large trees, 3) Medium tree 2) Young, small 1) Trees not vis d) Other fact Trees nost hare of 5) Principal con (1) Trees with id 2) Trees with id 2) Trees with id 2) Trees with id 2) Trees with no (1) Trees with	ublic visibil: potential for fi ees with some or medium tr es, or large tre , or medium/ ible to the pul- cors carved 7 or mon- mponents of a or members of lentifiable hist icularly good tone of the abo	quary ity & suitability for TPO have visibility, or prominent larg rees clearly visible to the pub ress with limited view only large trees visible only with blic, regardless of size re points (with no zero score) to reboricultural features, or vet of groups important for their point, commemorative or hat form, especially if rare or un ove additional redeeming feat	nd we te trees 1 lic 2 difficulty 1 qualifi- teran trees r cohesion oftat importance nusual tures	Highly suitable Suitable Suitable Barely suitable Probably unsuitabl TREE UNE NATILIZAL AN LOCATION	c HIGH FOS C C THAT PRO WELFE COEL	re & Nores (4 HL9 UISIBLE Manin 28, UP FORMS to UNDES A UDDE IN THIS
c) Relative p Consider sealistic 5) Very large tr 2) Large trees, 3) Medium tree 2) Young, small 1) Trees not vis d) Other fact Trees not vis d) Other fact Tree groups, 3) Trees with id 2) Trees with id 3) Foreseeable	ublic visibil: potential for fi ees with some or medium tr es, or large tre , or medium/ ible to the pul- cors reaved 7 or mon- mponents of a or members of lentifiable hist icularly good one of the abou- tiency assess reaved 9 or mon- hreat to tree threat to tree	quary ity & suitability for TPO have visibility, or prominent larg rees clearly visible to the pub ress with limited view only large trees visible only with blic, regardless of size re points (with no zero score) to reboricultural features, or vet of groups important for their point, commemorative or hat form, especially if rare or un ove additional redeeming feat	nd we te trees 1 lic 2 difficulty 1 qualifi teran trees r cohesion pitat importance husual tures \$core & Not	Highly suitable Suitable Suitable Barely suitable Probably unsuitabl Score & Not TREE UNE NATURAL AN LOCATION	c HIG POS C THAT PRO KOLFE COS L	re & Nores (4 HL4 UISIBLE Manings, UP Farms to UDES A UDES A UDES IN THIS 2. HAS STATE
c) Relative p Consider sealistic 5) Very large tr 2) Large trees, 3) Medium tree 2) Young, small 1) Trees not vis d) Other fact 7) Principal con 5) Principal con 5) Principal con 5) Principal con 5) Principal con 5) Tree groups, 3) Trees with id 2) Preceived th	ublic visibil: potential for fi ees with some or medium tr es, or large tre , or medium/ ible to the pul- cors rearved 7 or mon mponents of a or members of lentifiable hist icularly good one of the about the source of the source threat to tree threat to tree reat to tree	quary ity & suitability for TPO have visibility, or prominent larg rees clearly visible to the pub ress with limited view only large trees visible only with blic, regardless of size re points (with no zero score) to reboricultural features, or vet of groups important for their point, commemorative or hat form, especially if rare or un ove additional redeeming feat	nd we te trees 1 lic 2 difficulty 1 qualific teran trees r cohesion oftat importance husual tures Score & Not PLANNEO	Highly suitable Suitable Suitable Barely suitable Probably unsuitabl TILEE UNE NATULAL AN LOCATON es (3) NEW L REMOVAC OF	C SCO HIG POS POS POS CO CO CO CO CO CO CO CO CO CO	re & Nores (4 HL4 UISIBLE Manings, UP Farms to UDES A UDES A UDES IN THIS 2. HAS STATE
c) Relative p Consider sealistic 5) Very large tr 2) Large trees, 3) Medium tree 2) Young, small 1) Trees not vis d) Other fact Trees not vis d) Other fact Tree groups, 3) Trees with id 2) Trees with id 3) Foreseeable	ublic visibil: potential for fi ees with some or medium tr es, or large tre , or medium/ ible to the pul- cors rearved 7 or mon mponents of a or members of lentifiable hist icularly good one of the about the source of the source threat to tree threat to tree reat to tree	quary ity & suitability for TPO have visibility, or prominent larg rees clearly visible to the pub ress with limited view only large trees visible only with blic, regardless of size re points (with no zero score) to reboricultural features, or vet of groups important for their point, commemorative or hat form, especially if rare or un ove additional redeeming feat	nd we te trees 1 lic 2 difficulty 1 qualific teran trees r cohesion oftat importance husual tures Score & Not PLANNEO	Highly suitable Suitable Suitable Barely suitable Probably unsuitabl Score & Not TREE UNE NATURAL AN LOCATION	C SCO HIG POS POS POS CO CO CO CO CO CO CO CO CO CO	re & Nores (4 HL4 UISIBLE MCHINGS, UP FORMS A UDES A UDES A UDES IN THIS 2. HAS STAT
c) Relative p Consider sealistic 5) Very large tr 2) Large trees, 3) Medium tree 2) Young, small 1) Trees not vis d) Other fact 7) Principal con 5) Principal con 5) Principal con 5) Principal con 5) Principal con 5) Tree groups, 3) Trees with id 2) Preceived th	ublic visibil: potential for fi ees with some or medium tr es, or large tre , or medium/ ible to the pul- cors rearved 7 or mon mponents of a or members of lentifiable hist icularly good one of the about threat to tree threat to tree reat to tree ry only	quary ity & suitability for TPO have visibility, or prominent larg rees clearly visible to the pub ress with limited view only large trees visible only with blic, regardless of size re points (with no zero score) to reboricultural features, or vet of groups important for their point, commemorative or hat form, especially if rare or un ove additional redeeming feat	nd we te trees 1 lic 2 difficulty 1 qualific teran trees r cohesion oftat importance husual tures Score & Not PLANNEO	Highly suitable Suitable Suitable Barely suitable Probably unsuitabl TILEE UNE NATULAL AN LOCATON es (3) NEW L REMOVAC OF	C SCO HIG POS POS POS CO CO CO CO CO CO CO CO CO CO	re & Nores (4 HL4 UISIBLE MCHINGS, UP FORMS A UDES A UDES A UDES IN THIS 2. HAS STAT
c) Relative p Consider sealistic 5) Very large tr 2) Large trees, 3) Medium tree 2) Young, small 1) Trees not vis d) Other fact 7) Trees not vis d) Other fact 7) Tree groups, 3) Trees with id 2) Trees with a fact 2: Exped Trees must have a 5) Immediate th 3) Foreseeable 2) Perceived th 1) Precautionar	ublic visibil: potential for fi ees with some or medium tr es, or large tre , or medium/ ible to the pul- cors recrued 7 or mon mponents of a or members of lentifiable hist icularly good one of the above treat to tree threat to tree threat to tree reat to tree ry only ion guide	quary ity & suitability for TPO have visibility, or prominent larg rees clearly visible to the pub ress with limited view only large trees visible only with blic, regardless of size re points (with no zero score) to reboricultural features, or vet of groups important for their point, commemorative or hat form, especially if rare or un ove additional redeeming feat	nd we te trees 1 lic 2 difficulty 1 qualifi- teran trees r cohesion bitat importance nusual tures Score & Not PLANNED BE INSTRUC	Highly suitable Suitable Suitable Barely suitable Probably unsuitabl TREE UNE NATILIZAL AN LOCATION es (3) NEW U REMOVAL OF	e Second HIGH FOS FOS FOS FOS FOS FOS FOS FOS	re & Nores (4 HL9 UISIBLE Manin 23, UP FORMS A UDES A UDES A UDES A UDE IN THIS 2. HAS STATE 5, WORKS
c) Relative p Consider sealistic 5) Very large tr b Large trees, 3) Medium tree 2) Young, small 1) Trees not vis d) Other fact 7) Principal con f) Tree groups, 3) Trees with id 2) Perceived th 1) Precautionar Part 3: Decisi Any 0 1-6	ublic visibil: potential for fi ees with some or medium tr es, or large tre , or medium/ ible to the pul- cors recrued 7 or mon mponents of a or members of lentifiable hist icularly good one of the above threat to tree threat to tree threat to tree reat to tree reat to tree ry only ton guide Do not a	quartr ity & suitability for TPO have visibility, or prominent larg rees clearly visible to the pub- ess with limited view only large trees visible only with blic, regardless of size re points (with no zero score) to arboricultural features, or vet of groups important for their point, commemorative or half form, especially if rare or un ove additional redeeming feat <u>siment</u> re points to qualiffe	nd we te trees 1 lic 1 difficulty 1 qualifi- teran trees r cohesion oftat importance husual tures Score & Not PLANNED BE INSTRUC Add Scores :	Highly suitable Suitable Suitable Barely suitable Probably unsuitabl Score & Not TILEE UNE NATILIAL AN LOCATON es(3) NEW L REMOVAL OF TED IMMINE	sco HIG Pos Pos THAT PRO KULFE COL THAT PRO KULFE C	re & Nores (4 HL4 UISIBLE Maning 3, IP farms th UDES A UDES A UDES A UDES IN THIS 2. HAS STATE 5, WARKS
c) Relative p Consider sealistic 5) Very large trees, 3) Medium tree 2) Young, small 1) Trees not vis d) Other fact Trees not vis d) Other fact Tree groups, 3) Trees with id 2) Perceived th 1) Precautionar Part 3: Decisi Any 0	ublic visibil: potential for fi ees with some or medium tr es, or large tre , or medium/ ible to the pul- cors recrued 7 or mon mponents of a or members of lentifiable hist icularly good one of the above treat to tree threat to tree threat to tree reat to tree reat to tree reat to tree TPO ind	quartr ity & suitability for TPO have visibility, or prominent large ress clearly visible to the pub- ess with limited view only large trees visible only with blic, regardless of size re points (with no zero score) to arboricultural features, or vet of groups important for their form, especially if rare or un ove additional redeeming feat <u>siment</u> re points to qualiff:	nd we te trees 1 lic 1 difficulty 1 qualifi- teran trees r cohesion oftat importance husual tures Score & Not PLANNED BE INSTRUC Add Scores :	Highly suitable Suitable Suitable Barely suitable Probably unsuitabl Score & Not TILEE UNE NATILIAL AN LOCATON es(3) NEW L REMOVAL OF TED IMMINE	sco HIG Pos Pos THAT PRO KULFE COL THAT PRO KULFE C	re & Nores (4 HL4 UISIBLE Maning 3, IP farms th UDES A UDES A UDES A UDES IN THIS 2. HAS STATE 5, WARKS
c) Relative p Consider sealistic 5) Very large tr beinge trees, 3) Medium tree 2) Young, small 1) Trees not vis d) Other fact 7) Principal con being the sealing 3) Trees with id 2) Perceived th 1) Precautionar Part 3: Decisi Any 0 1-6	ublic visibil: potential for fi ees with some or medium tr es, or large tre , or medium/ ible to the pul- cors recrued 7 or mon mponents of a or members of lentifiable hist icularly good one of the above treat to tree threat to tree threat to tree reat to tree reat to tree reat to tree TPO ind	quart ity & suitability for TPO have visibility, or prominent larg ress clearly visible to the pub- ess with limited view only large trees visible only with blic, regardless of size re points (with no zero score) to reboricultural features, or vet of groups important for their roric, commemorative or hat form, especially if rare or un we additional redeeming feat <u>siment</u> re points to qualific points to qualific	nd we te trees 1 lic 2 difficulty 1 qualifi- teran trees r cohesion bitat importance nusual tures Score & Not PLANNED BE INSTRUC	Highly suitable Suitable Suitable Barely suitable Probably unsuitabl Score & Not TILEE UNE NATILIAL AN LOCATON es(3) NEW L REMOVAL OF TED IMMINE	e Second HIGH FOS FOS FOS FOS FOS FOS FOS FOS	re & Nores (4 HL4 UISIBLE Maning 3, IP farms th UDES A UDES A UDES A UDES IN THIS 2. HAS STATE 5, WARKS

.

and a second second

and a start of the second s

<u>.</u>	RECEIVED				06/06/2017
k.	¹ - 8 JUN 2017	7	Mr B	Benjami	n Smith
	North Warwicks		14 Ci	14 Cromwell Road	
	<u>Borough Coun</u>		Tam	worth	
			Staff	ordshire	2
This matter is being dealt with by				B79 8	ND
Annie Ryan			Tell:	074779	66601
North Warickshire B Your Ref : AR/TPO- 713.	5	entineti at etterite för som ved in ber	RECEIVED	E mail	neb_star@hotmail.co.uk
My Ref : WK342677	000/2		- 8 JUN 2017		
		{	th Warwickshir rough Council	-	

Dear Council

I write this letter today in relation to a Tree Preservation Order issued to my address on 27 April 2017

(Birchmoor Road, Polesworth, B78 1AB)

As the New Land owner since (02/02/2017) I do wish to appeal against the order being made and therefore put my reasons below.

My two main reasons to purchase the land at auction was to tidy it up for curb side appeal and help inprove the appreance of the local area, also for investment purposes.

The land was sold to myself as overgrown which required attention (see attached), and since the start of march 2017 not april 27th as stated work slowly started cutting back bushes to tidy the area and stop it becoming a dumping ground, however it is deeply overgrown and will take years for myself to get it all back under controll.

My intensions are not to cut all the tree's down but to trim/shape some of the wild tree's back and take out some dead ones that's required like T13 and give them some care and attention, this work is deeply required as no maintence has been carried out on the land for many years. At a later date maybe plan to install a nice looking low boundary fence and a Tree Preservation Order would stop all the work to countinue.

As the New Land owner i would also like to feel i have a duty of care with my property and would hope i have the council's approval to tidy the property for inprovement within the nice tidy area of polesworth nearby, this order would stop the best apperance being achived.

An order against the tree,s would also stop the potential use's of the land in the furture.

However im also against seeing good healthy tree's being cut, Hence no order is needing to be made against the tree's as a high level of care is being taken and its not my intension to cut down, top, lop, uproot unnecessary tree's

్ర

Following the start of work, a few nabour's have spoken to myself asking about my intension's with the land and ive reassured them no planning for dewellings is going to happen just to tidy/open the land to its once former glory, to which some approve and are looking forward to finaly get back their open view's of the gorgeous country field lands that hide behind.

When contacted about this matter by Andy Watkins he approved and said to countinue on tidying the small tree's myself but would recommend a trained tree surgeon to fall the larger tree,s as a safe working area and duty to public safty would be paramount (to this i approve), if it was the case to fall large tree's which this however is not the case, specially T1 oak and T2 T3 ash tree's but T4-T14 the lime tree,s do require work and Andy stated to removed T15 damson.


Finally i deeply object against the order being made as that it would severely cripple the potential re-sale value when the time comes to re- sell the property as this puts potential buyer's off and would not be fair to myself as this is my investment, and their has never been an order made before and is not required now.

Hope my reasons put forward are clear and understood as mentioned this is a slow process and would like to be kept updated on the matter by letter when a report is complete and meetings about the decisions are taking place.

Yours sincerely

Vi, SMI

Benjamin Smith



de (eaving

ns in place. Ect LOCATION

Located on Birchmoor Road on the opposite side of the road to numbers 34 - 82.

TENURE: Freehold with vacant possession

loveitts.co.uk

* Please refer to Auction Information point No 10 found at the front of this catalogue



.