List of Maps (from Table of Contents)

1a & 1b Individual Maps Key	2
2. Atherstone Site Allocations H1, H2, E1-2021	4
3. Polesworth with Dordon Site Allocations 2021	5
4. Dordon Employment Allocations 2021	6
5. Coleshill Site Allocations H3 & C1	7
6. Coleshill North & Hams Hall_Site Proposals 2021	8
7. Land adjoining Tamworth, west of Robey's Lane_Site Allocation 2021	9
8.& 9. Lindridge Rd, Langley SUE addition, Wishaw_Site Allocation 2021	10
10. Land south of A5, MIRA, Caldecote E4_Site Allocation 2021	12
11a. Baddesley Ensor & Grendon_Allocated & Reserved Site Allocations 2021	13
11b. Baddesley Ensor & Grendon_Allocated & Reserved Site Allocations 2021	14
12. Hartshill and Ansley Common_Site Allocations 2021	15
13. Kingsbury Development Boundary 2021	16
14. Water Orton Allocations 2021	17
15. Ansley Village_Site Allocations 2021	18
16. Newton Regis_Site Allocations 2021	19
17. Shuttington_Site Allocations 2021	20
18. Warton Site allocation & Development Boundary 2021	21
19. Wood End_Site allocation and Development Boundary 2021	22
20. New Arley_Development Boundary 2021	23
21. Old Arley_Development Boundary 2021	24
22. Austrey_Development Boundary 2021	25
23. Curdworth_Development Boundary 2021	26
24. Fillongley_Development Boundary 2021	27
25. Hurley_Development Boundary 2021	28
26. Piccadilly_Development Boundary 2021	29
27. Shustoke_Development Boundary 2021	30
28. Whitacre Heath_Development Boundary 2021	31
29. Ridge Lane_Development Boundary 2021	32

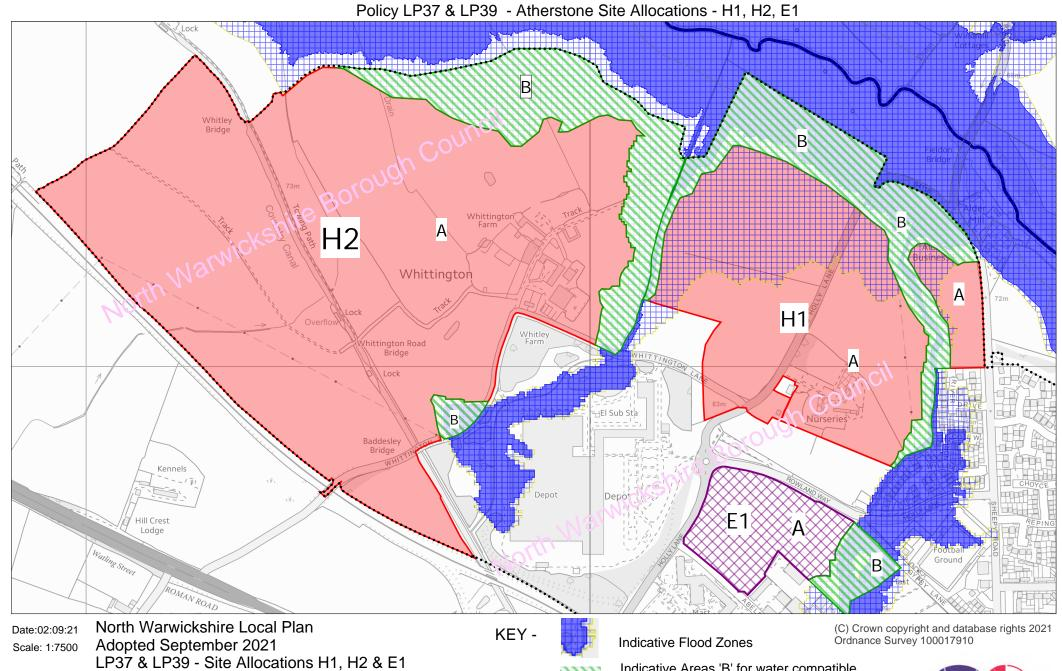
POLICY MAP KEY

Bu	ilt Environment Policies	Historic Environment Policies	
	- Development Boundary (Black dotted line)		- Conservation Areas (red triangle boundary)
	- Allocated Housing Sites (red boundary/pink shading)		- Scheduled Ancient Monument (star & blue boundary/RH diagonal fill
	- Reserve housing sites (red boundary/diagonal red hatch)	2,200	- Historic Park & Garden (red boundary & vertical green hatch fill)
	- Allocated employment sites (purple boundary & hatching)	Natural Environment – Green Space Policies	
TECHNOLOGY PA	Broad location of MIRA - Technology Park & Enterprise Zone (Purple Arrows)		-Strategic Gap (red boundary, green dash/dot fill)
	- Town Centre Boundary (orange boundary & hatching)		- SSSi's – Site of Scientific Interest (dark brown dash/dot boundary, light brown hatch fill)
	- Neighbourhood Centres (purple dash and star)		 Local Nature Reserve's (green dash boundary, OS heath/marsh/tree scrub fill)
	- Community policies, S1 & C1 (Blue boundary & blue fill)	Farm	 Local Geological Sites (LGS) (Formerly RIG's), (brown dashed boundary hatch brown fill and circle symbol)
	Transport Policies	Natural Environment (Cont'd)	
	- Safeguarded new rail station site (black boundary & blue fill)	Mont Park Wood	- Ancient Woodland (green boundary, horizontal brown lined fill)

Trai	Transport Policies (Cont'd)		Natural Environment (Cont'd)	
	 Safeguarded former rail routes (blue dot/dash boundary & blue dotted fill) 		- Green Belt (green boundary and diagonal green hatch fill)	
(2) (2) (3) (4) (4) (4) (4) (4) (4) (4) (4) (4) (4	- HS2 safeguarded area (purple dot/dash boundary & tall hatch fill)		Green Belt Infill - Boundaries (green dot boundary washed over by Green Belt)	

PLEASE NOTE:

Please be aware the Maps generally show individual policies. When looking at a place or settlement it is important to look through the full set of maps as there may be other designations shown on other maps. Once the Local Plan has been adopted the mapping will be combined to produce one Policies Map.



North Warwickshire **Borough Council**

Atherstone Development Boundary

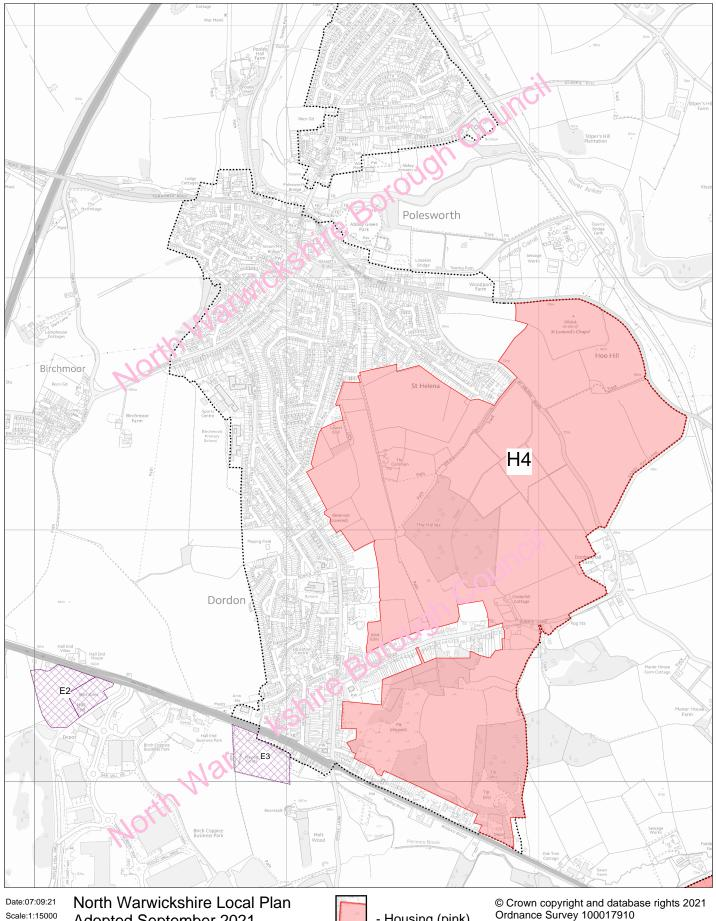


Indicative Areas 'B' for water compatible development, flood storage, informal and natural open space/green space.

Indicative Areas 'A' for flood risk vulnerable development (subject to Flood risk assessment).



Policy LP37 & LP39 - Polesworth with Dordon - Sites Allocations



Adopted September 2021 Site Allocations H4, E2 & E3




- Housing (pink)



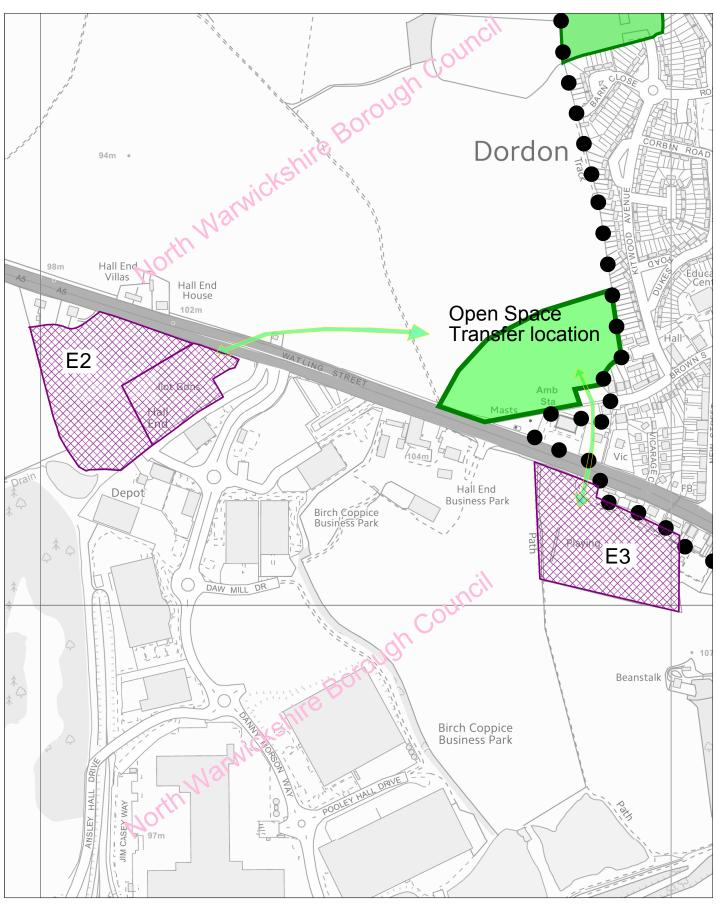
- Employment (purple hatch)





- Development Boundary

Policy LP39 & LP20 - Dordon - Employment Site Allocations & Open Space Transfer



North Warwickshire Local Plan Adopted September 2021 Employment Site Allocations E2 & E3 © Crown copyright and database rights 2021 Ordnance Survey 100017910





- Proposed transfer of existing recreational open space to new location



Policy LP37 - Coleshill Site Allocations H3 & C1 Leisure Centre C1 Cemetery Extension Recn H3: Allot

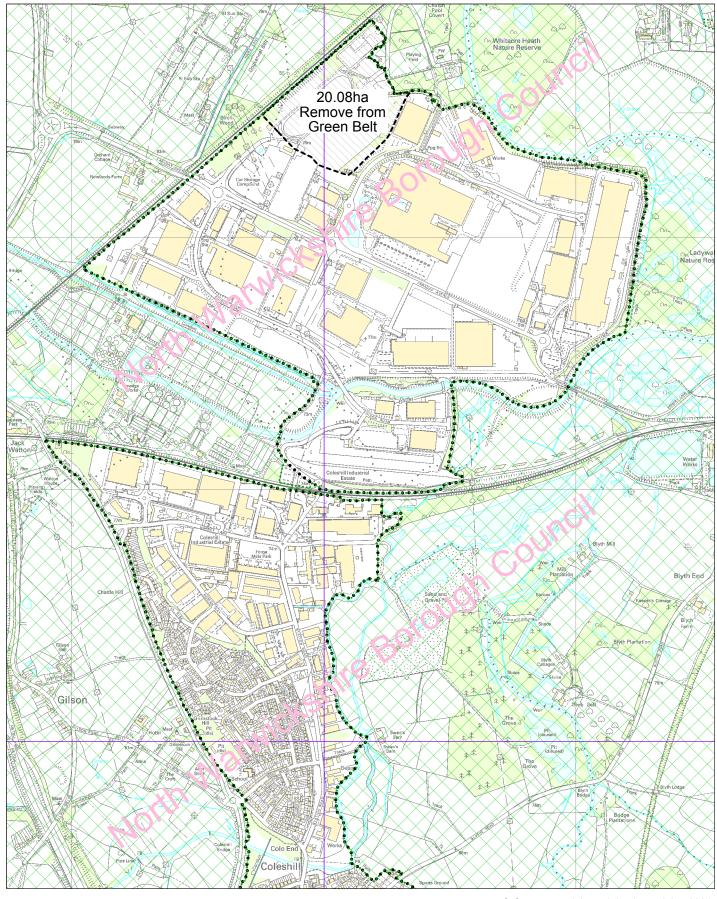
Date:02:09:21 Scale: 1:5000 North Warwickshire Local Plan Adopted September 2021 Coleshill Site Allocations © Crown copyright and database rights 2021 Ordnance Survey 100017910



Housing Allocation H3 - Pink Cemetery Extension C1 - Blue Green Belt - Hatched Green



Coleshill North & Hams Hall - Power Station 'B' Site remove from Green Belt



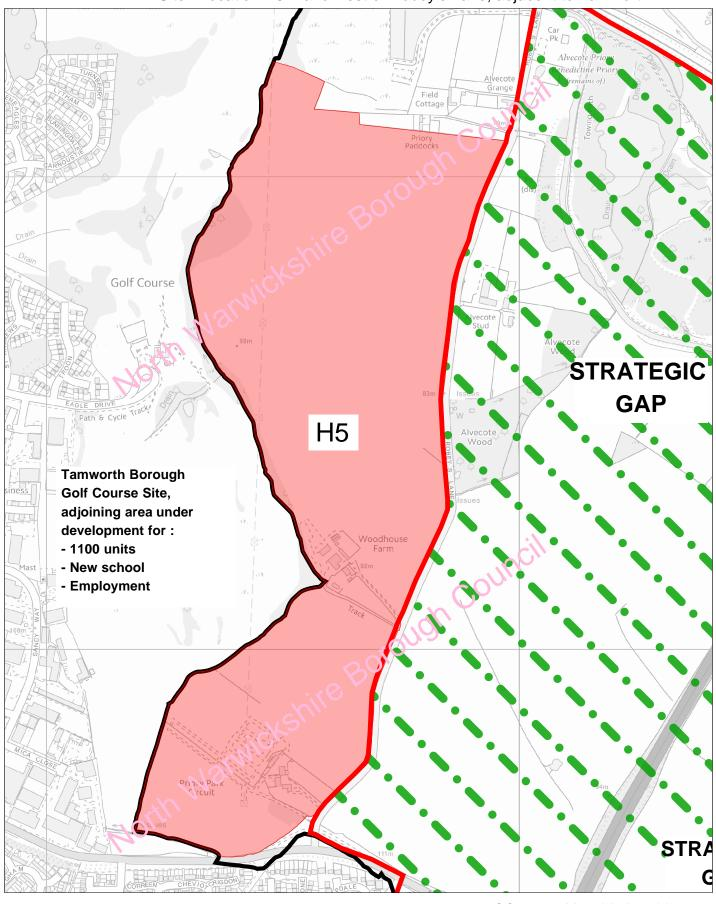
North Warwickshire Local Plan Adopted September 2021 © Crown copyright and database rights 2021 Ordnance Survey 100017910



Former Power Station 'B' Site removed from Green Belt



Policy LP37 - Adjacent adjoining settlements Site Allocation H5 -Land west of Robey's Lane, adjacent to Tamworth



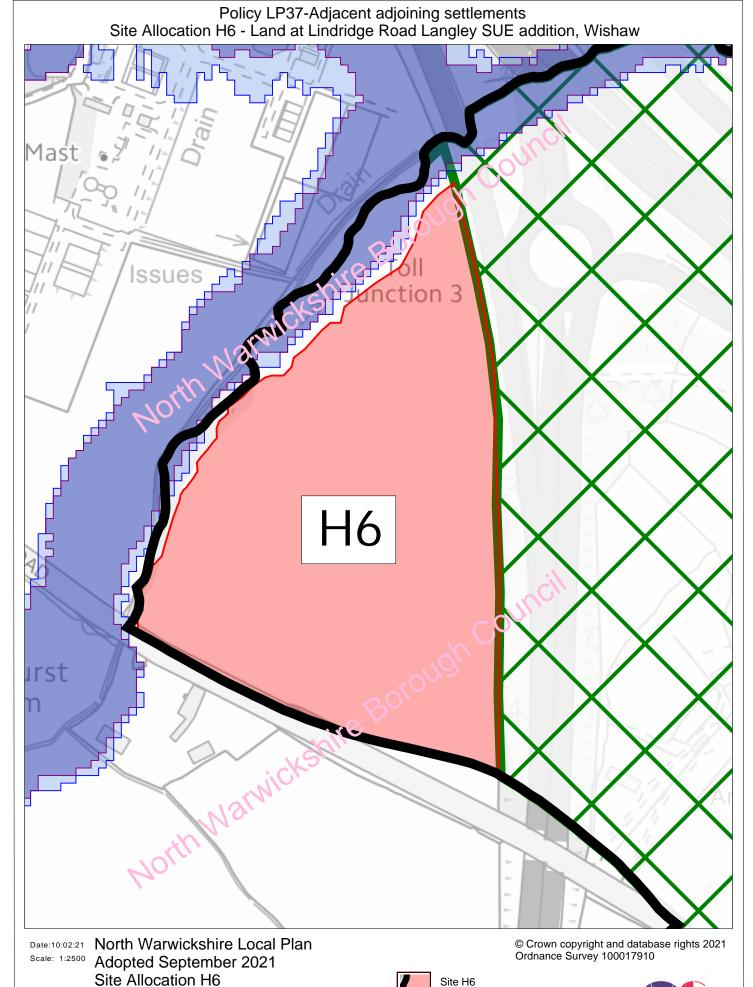
Date:07:09:21 Scale: 1:8000 North Warwickshire Local Plan Adopted September 2021 Site Allocation H5 © Crown copyright and database rights 2021 Ordnance Survey 100017910





Borough Boundary





North Warwickshire **Borough Council**

and Borough Boundary

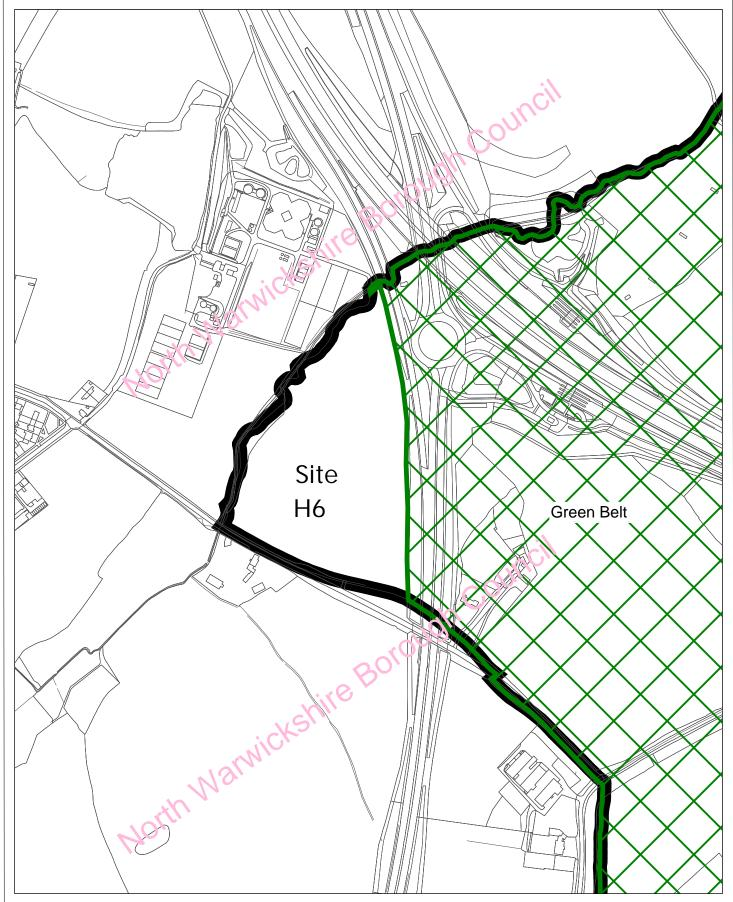
Flood Zones 2 & 3 illustrative





Site Proposal H6 area removed from Green Belt - Green Belt revised boundary

Site Allocation H6 - Remove from Green Belt

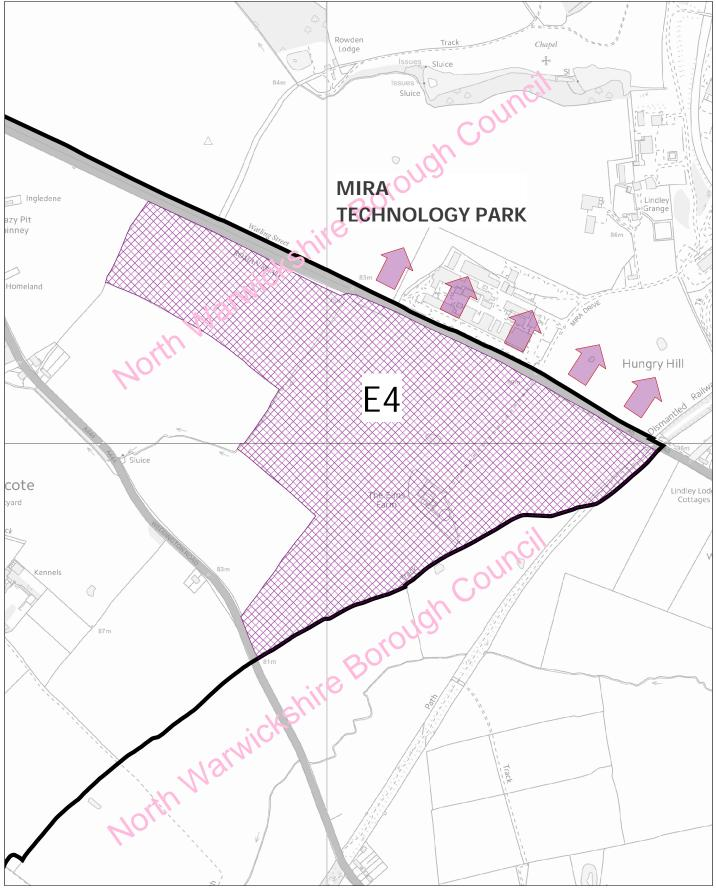


Date:13:01:21 Scale: 1:5000 North Warwickshire Local Plan Adopted September 2021 © Crown copyright and database rights 2021 Ordnance Survey 100017910





Policy LP39 - Employment Site Allocation E4, Land south of A5, MIRA



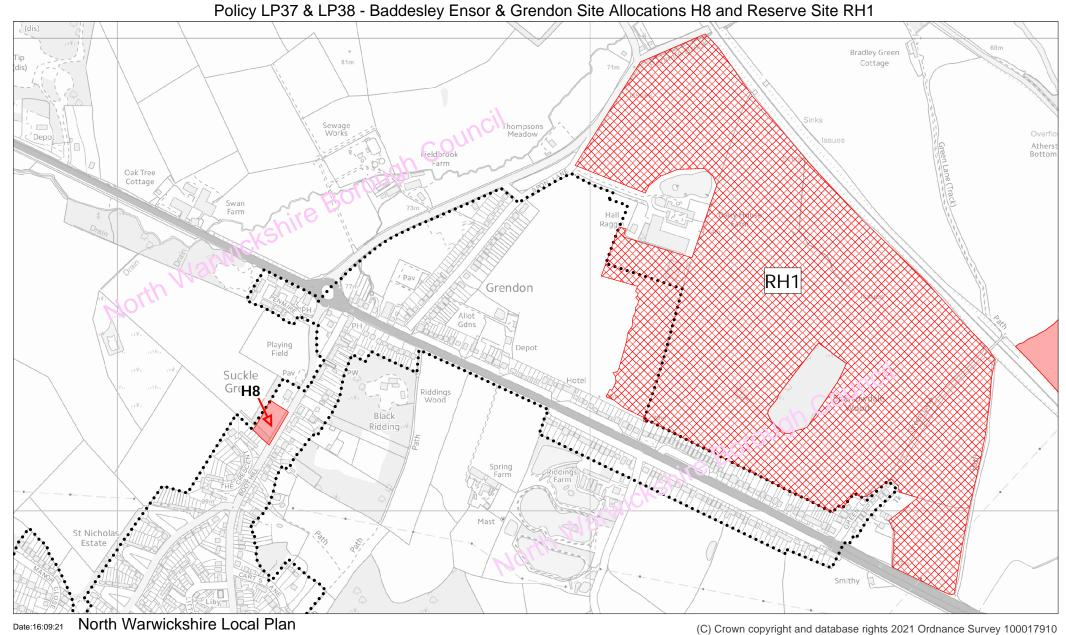
Date:07:09:21 Scale: 1:8000 North Warwickshire Local Plan Adopted September 2021 Site Allocation E4 - Minimum 42ha © Crown copyright and database rights 2021 Ordnance Survey 100017910





 Location of MIRA Technology Park & Enterprise Zone





Date:16:09:21 North Warwickshire Local Plan
Scale: 1:8000 Adopted September 2021
Site Allocations H8 & Reserve Site RH1

Development Boundary - dotted line

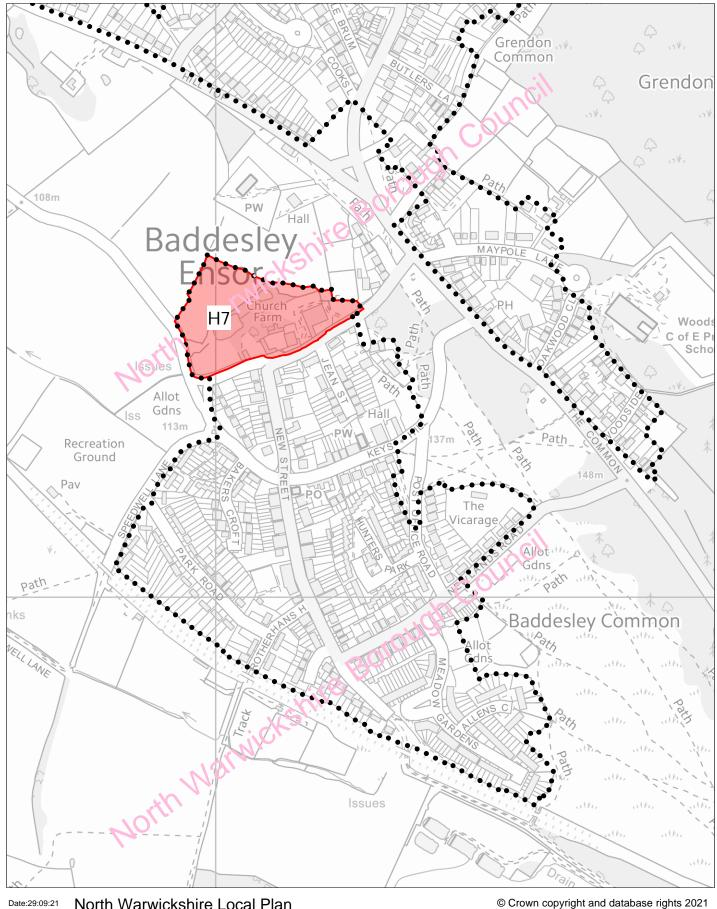




Reserve Site RH1 (hatched red) includes 3+ ha's within Development Boundary



Policy LP37 & LP38 - Baddesley Ensor & Grendon Site Allocations H7



Scale: 1:5000

North Warwickshire Local Plan Adopted September 2021 Site Allocations H7

© Crown copyright and database rights 2021 Ordnance Survey 100017910

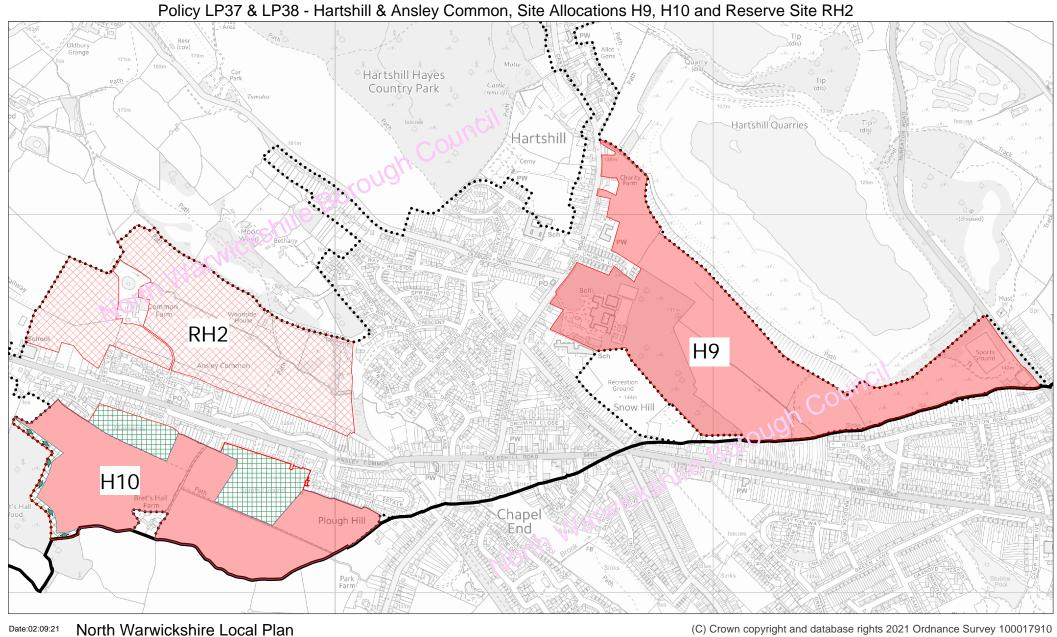




Development Boundary - dotted line







Scale: 1:10000

North Warwickshire Local Plan Adopted September 2021 Site Allocations H9, H10 & Reserve Site RH2





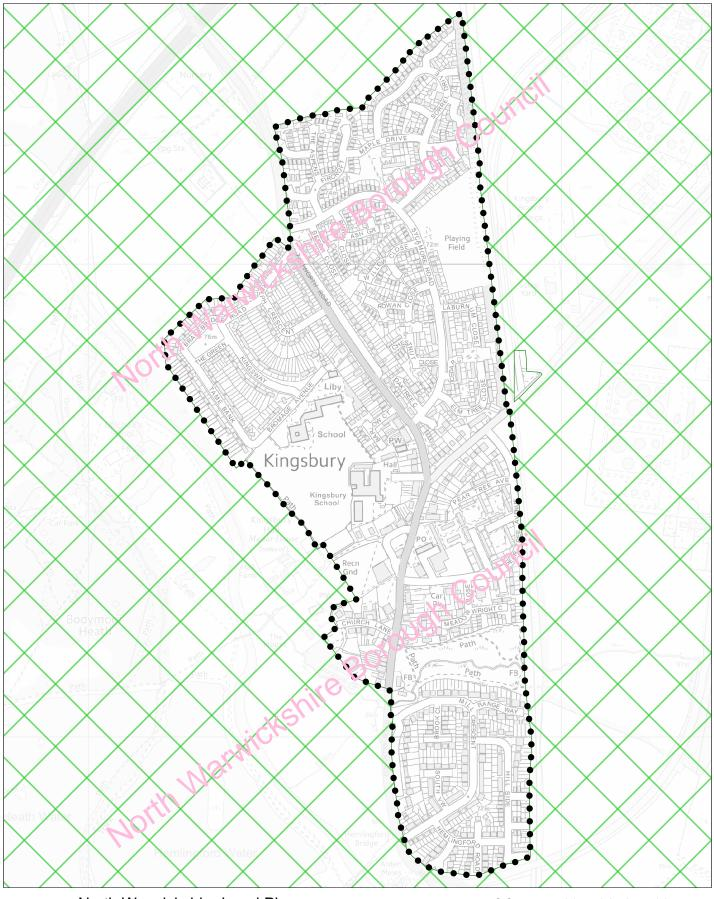
H10 - Allotments and Sports Ground, retain & enhance.



H10 - Minimum 15 Buffer around Ancient Woodland, Bret's Hall Wood .



Policy LP2 - Kingsbury Development Boundary



Date:02:09:21 North Warwickshire Local Plan Scale: 1:8000 Adopted September 2021 Kingsbury Development Boundary © Crown copyright and database rights 2021 Ordnance Survey 100017910





Development Boundary - dotted line Green Belt hatched



Policy LP37 - Water Orton Site Allocations, H11 and S1 New School Site S1 H11

Date:03:09:21 Scale: 1:5000 North Warwickshire Local Plan Adopted September 2021 Site Allocations H11 & S1 (C) Crown copyright and database rights 2021 Ordnance Survey 100017910 $\,$

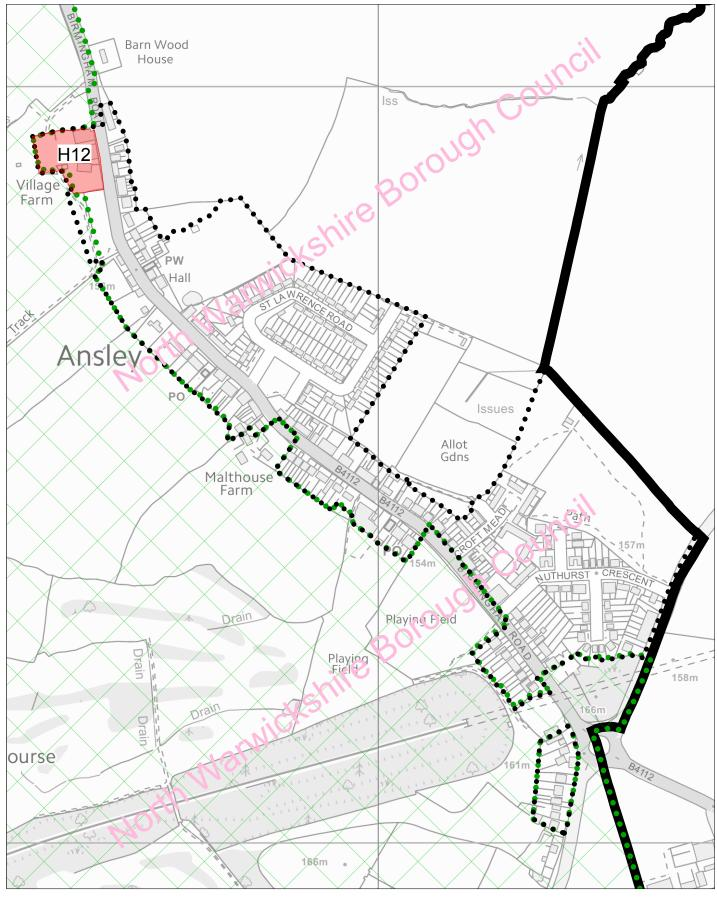




New school allocation S1, and redevelopment of old school site H11 involve Green Belt release.Old historic school building, shown highlighted in blue, to be retained.



Policy LP37 - Ansley Village - Site Allocation and Development Boundary



North Warwickshire Local Plan Adopted September 2021 Site Allocation H12 © Crown copyright and database rights 2021 Ordnance Survey 100017910

Green Belt shown hatched





Development Boundary - dotted line



Policy LP37 - Newton Regis - Site Allocation and Development Boundary Newton Regis Hall Newholme **Playing** Field 83m Newton Regis C of E rimary School Rectory GTON Newton (Farm 78m © Crown copyright and database rights 2021 Ordnance Survey 100017910 North Warwickshire Local Plan Adopted September 2021 Site Allocations H14

Development Boundary - dotted line

North Warwickshire Borough Council Ordnance Survey

Licensed System Supplier

Policy LP37 - Shuttington Site Allocation & Development Boundary Playing Field H15 1.2ha Shuttington Farm 00-

North Warwickshire Local Plan Adopted September 2021 Site Allocations H15 © Crown copyright and database rights 2021 Ordnance Survey 100017910

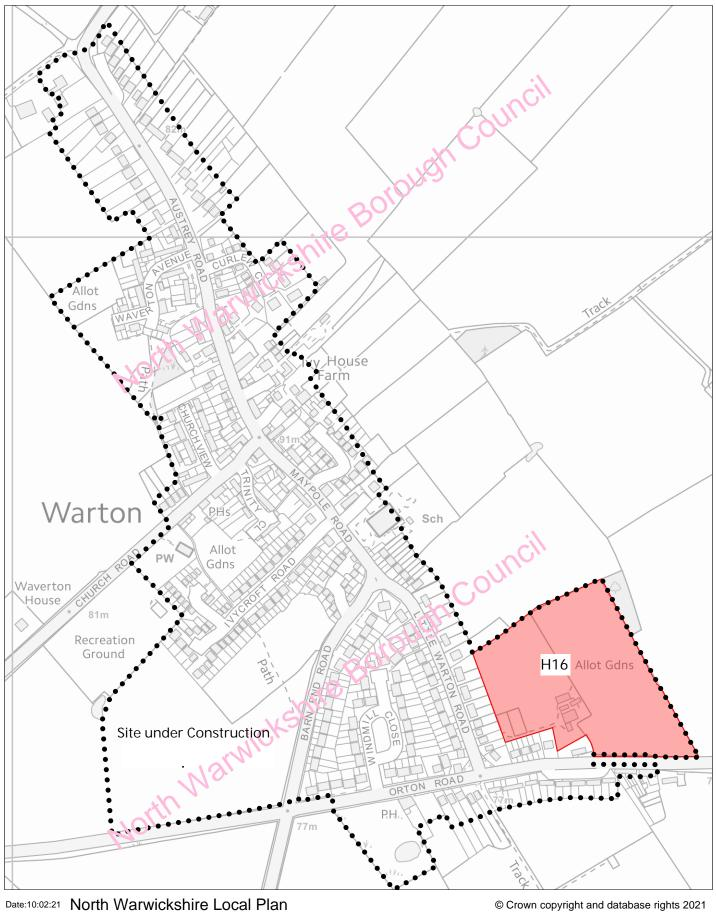




Development Boundary - dotted line



Policy LP37 - Warton Site Allocation & Development Boundary



Scale: 1:5000 Adopted September 2021 Site Allocation H16

© Crown copyright and database rights 2021 Ordnance Survey 100017910



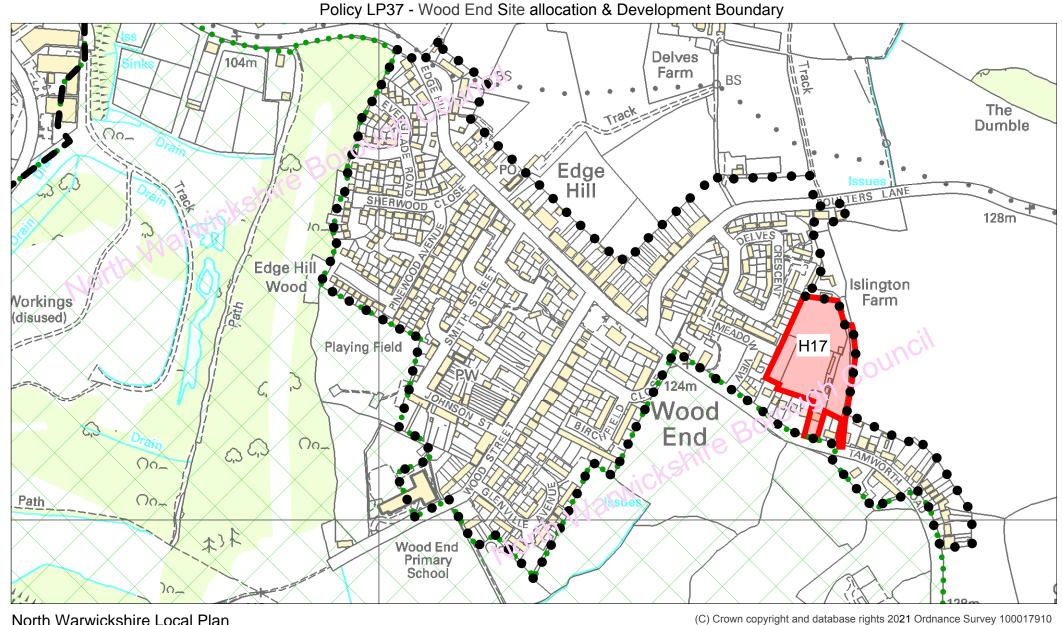
Warton Site Proposals Allocation H16.



Development Boundary - dotted line



North Warwickshire **Borough Council**



North Warwickshire Local Plan Adopted September 2021 Site Allocations H17



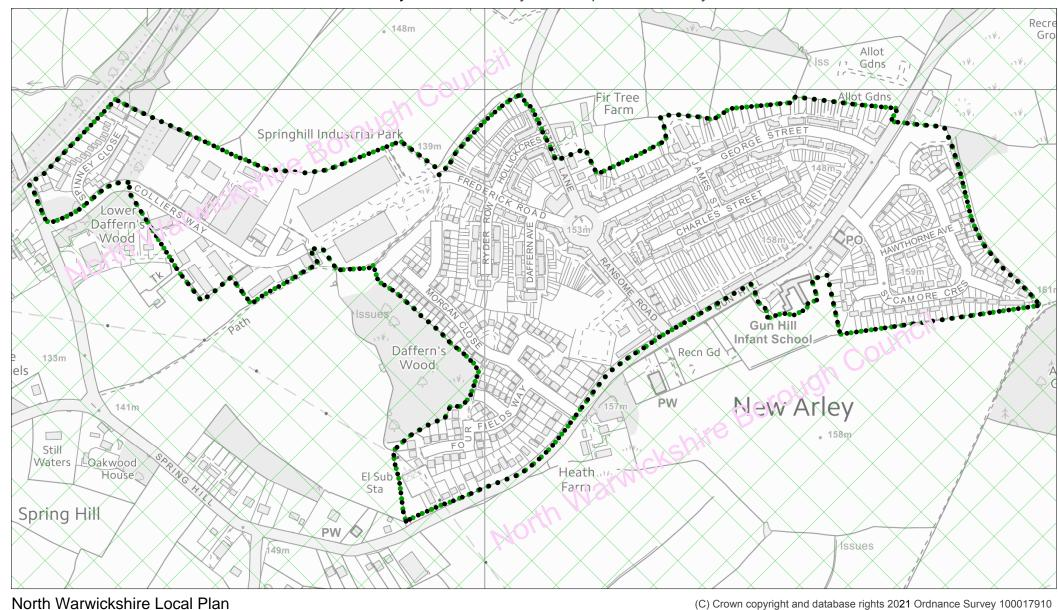
Development Boundary - dotted line

Green Belt shown hatched.



North Warwickshire Borough Council

Policy LP2 - New Arley - Development Boundary



North Warwickshire Local Plan Adopted September 2021 New Arley Development Boundary



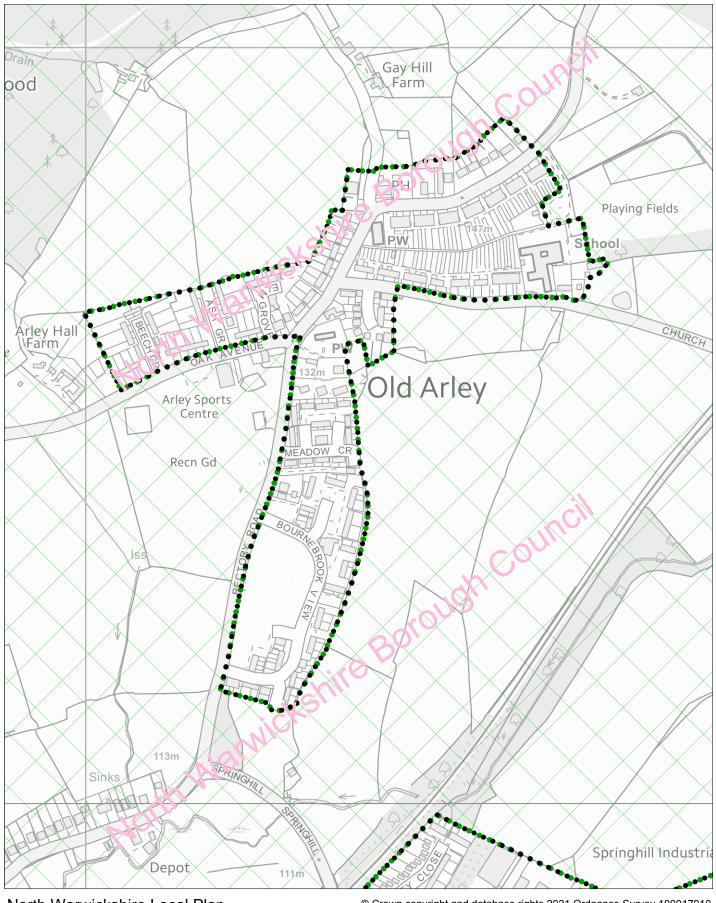
Development boundary maintained - dotted line



North Warwickshire **Borough Council**

Green Belt shown hatched

Policy LP2 - Old Arley Development Boundary



North Warwickshire Local Plan Adopted September 2021 Old Arley Development Boundary © Crown copyright and database rights 2021 Ordnance Survey 100017910



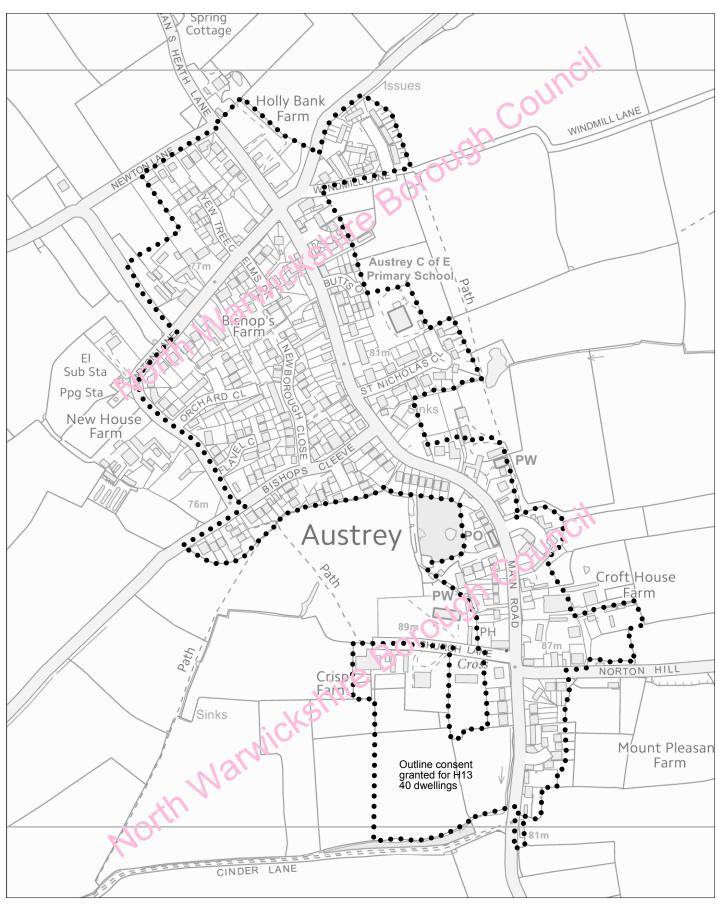


Development boundary maintained - dotted line

Green Belt shown hatched



Policy LP2 - Austrey Development Boundary



North Warwickshire Local Plan Adopted September 2021 Austrey Development Boundary © Crown copyright and database rights 2021 Ordnance Survey 100017910

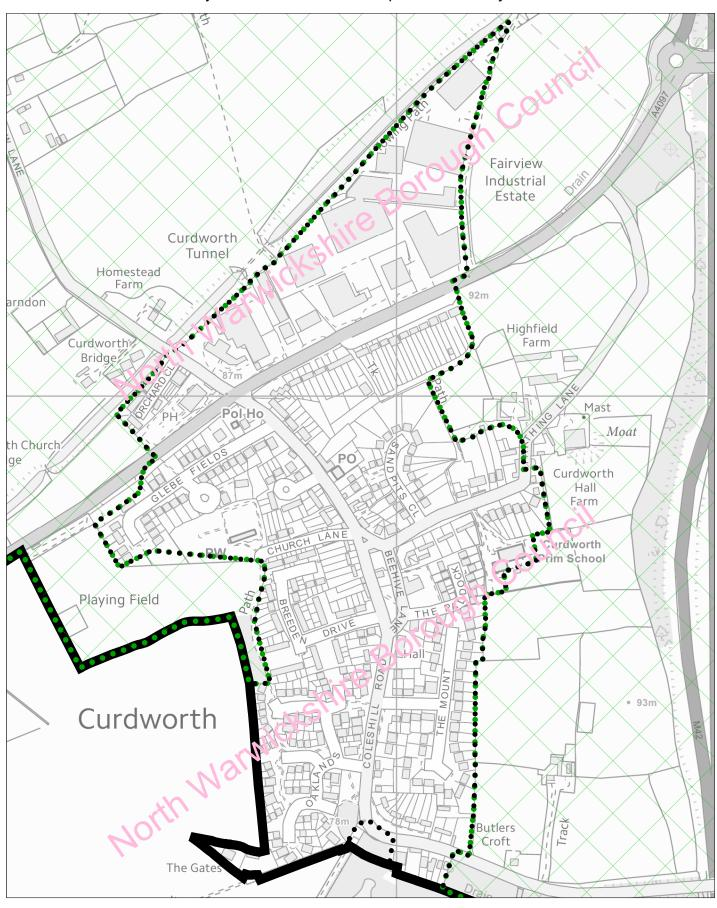




Development boundary - dotted line



Policy LP2 - Curdworth Development Boundary



North Warwickshire Local Plan Adopted September 2021 Curdworth Development Boundary

© Crown copyright and database rights 2021 Ordnance Survey 100017910

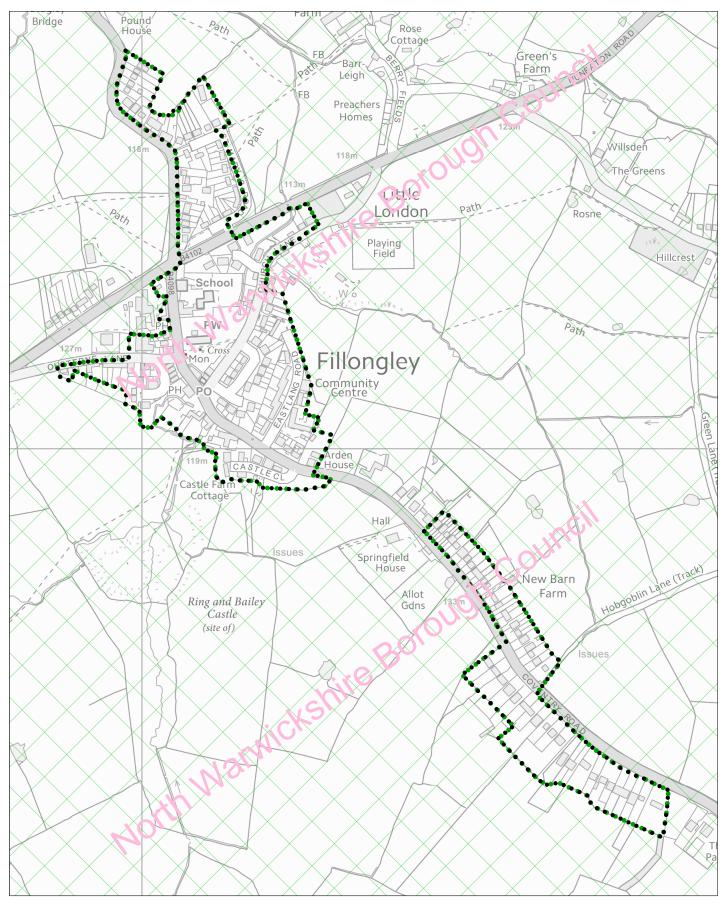
Ordnance Survey

Licensed System Supplier

Development Boundary maintained - dotted line Green Belt shown hatched



Policy LP2 - Fillongley Development Boundary



North Warwickshire Local Plan Adopted September 2021 Fillongley Development Boundary © Crown copyright and database rights 2021 Ordnance Survey 100017910

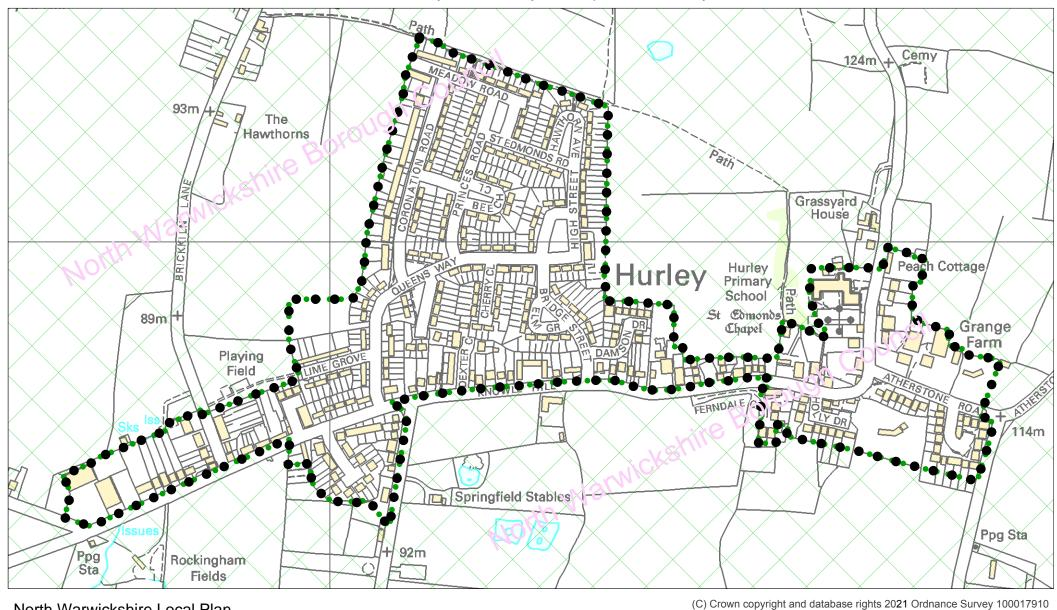




Development boundary maintained - dotted line Green Belt shown hatched



Policy LP2 - Hurley Development Boundary



North Warwickshire Local Plan Adopted September 2021 Hurley Development Boundary



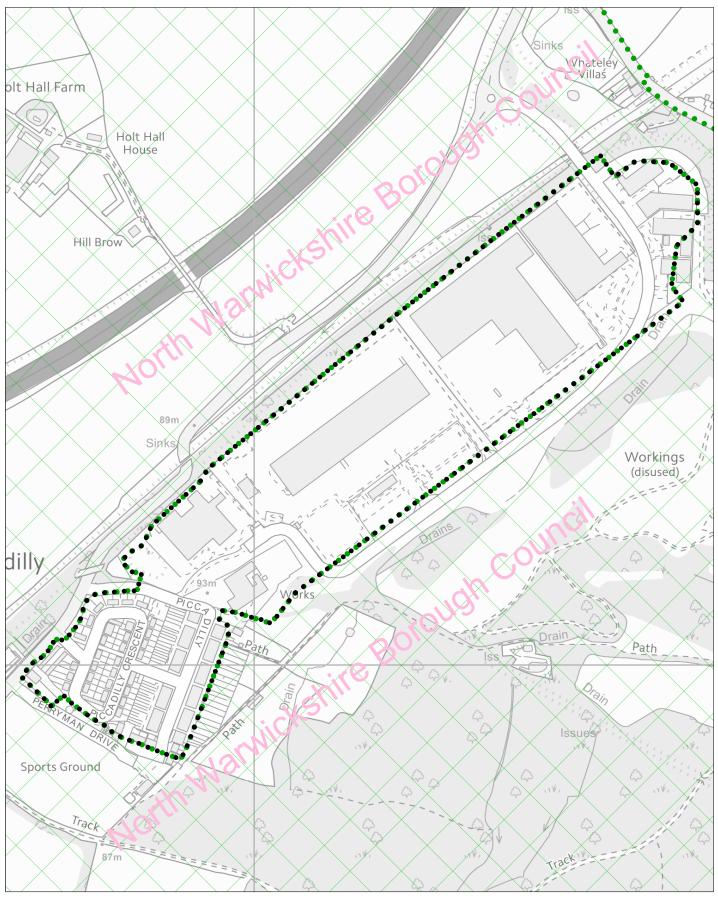


Development Boundary maintained.dotted line Green Belt shown hatched.



Licensed System Supplier

Policy LP2 - Piccadilly Development Boundary



North Warwickshire Local Plan Adopted September 2021 Piccadilly Development Boundary © Crown copyright and database rights 2021 Ordnance Survey 100017910

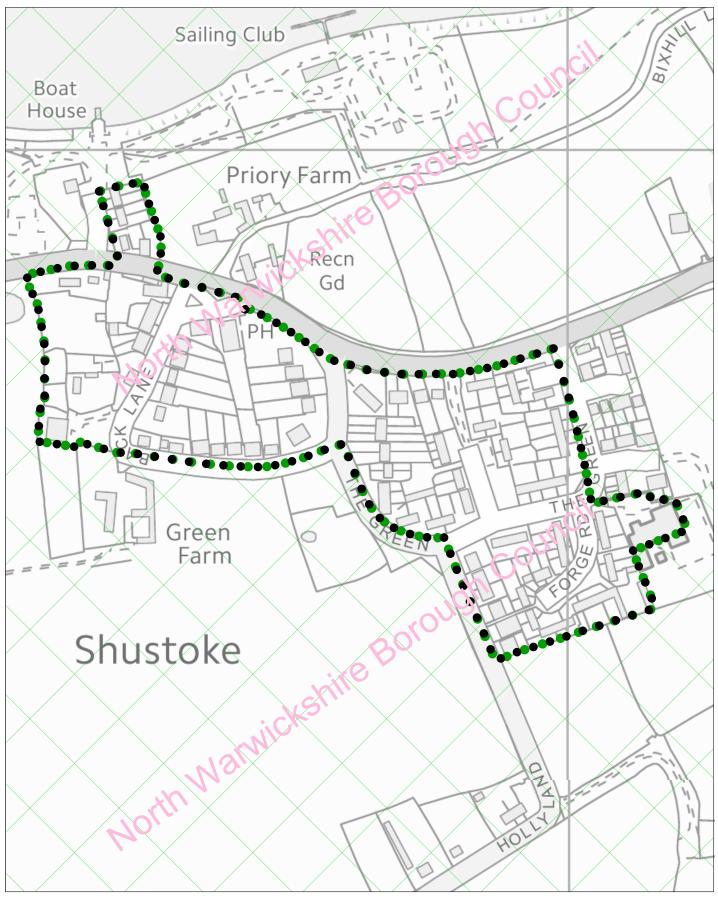




Development boundary maintained - dotted line Green Belt shown hatched



Policy LP2 - Shustoke - Development Boundary



North Warwickshire Local Plan Adopted September 2021 Shustoke Development Boundary © Crown copyright and database rights 2021 Ordnance Survey 100017910

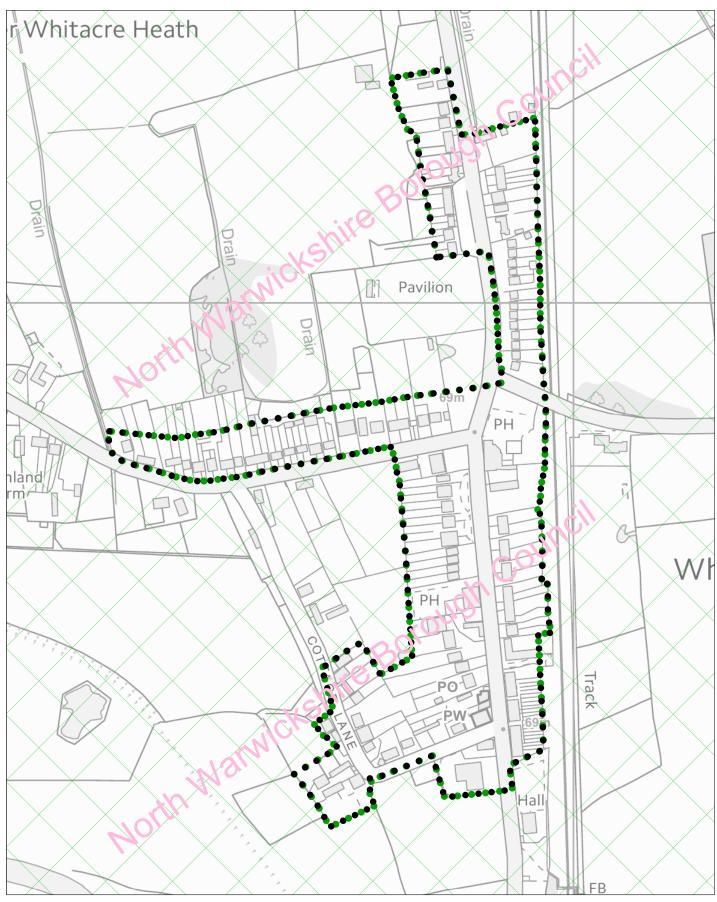




Development boundary maintained - dotted line Green Belt shown hatched



Policy LP2 - Whitacre Heath Development Boundary



North Warwickshire Local Plan Adopted September 2021 Whitacre Heath Development Boundary © Crown copyright and database rights 2016 Ordnance Survey 100017910

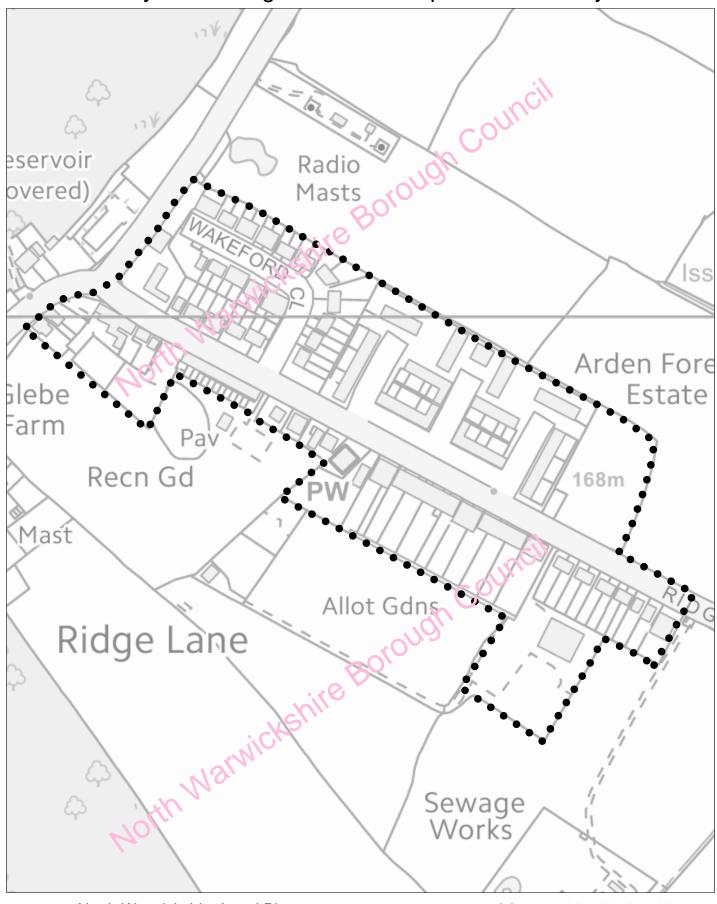




Development boundary maintained - dotted line Green Belt shown hatched



Policy LP2 - Ridge Lane Development Boundary



Date:02:09:21 Scale: 1:2500 North Warwickshire Local Plan Adopted September 2021 Ridge Lane Development Boundary © Crown copyright and database rights 2021 Ordnance Survey 100017910





Development Boundary - dotted line

